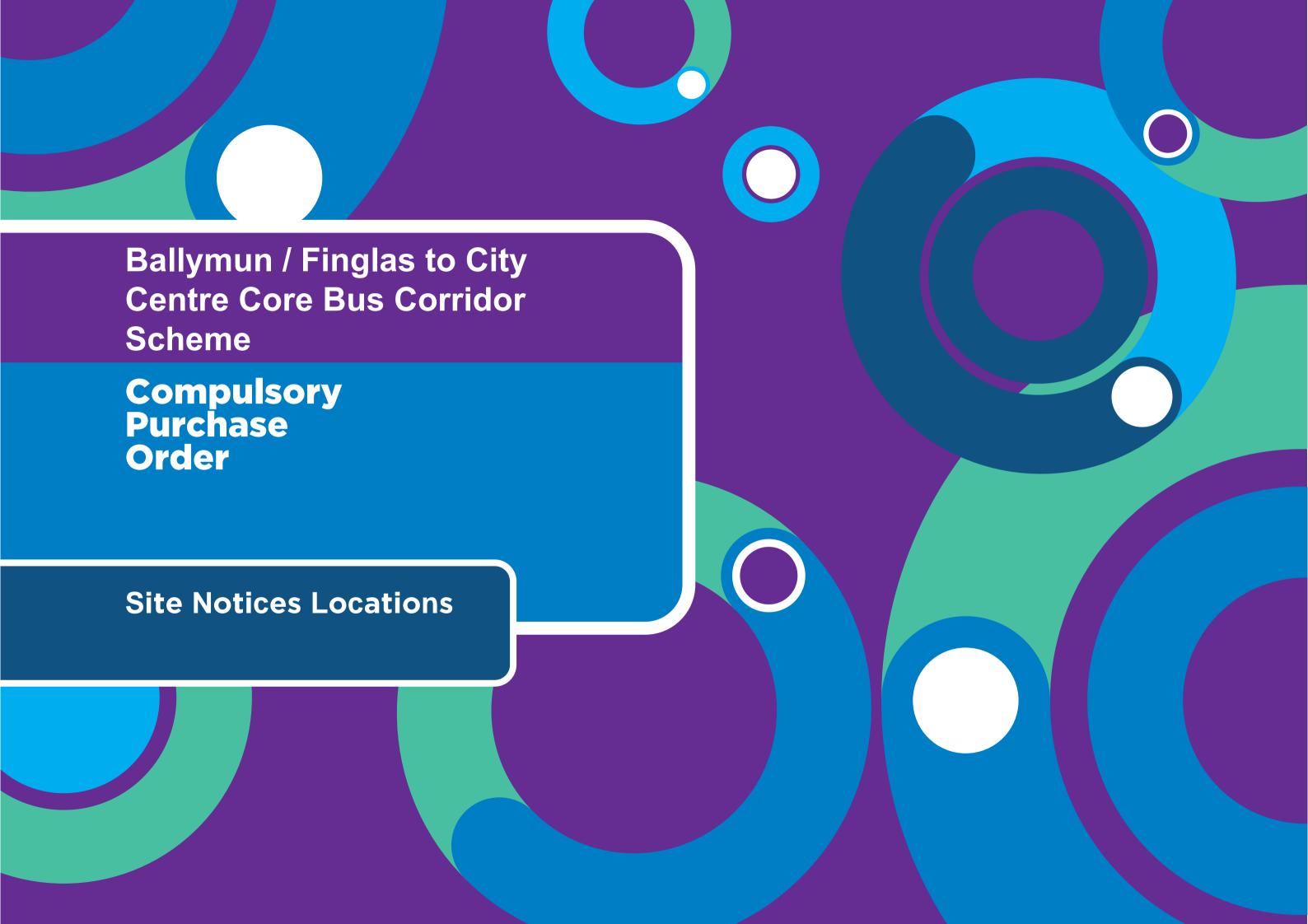
Ballymun / Finglas to City Centre Core Bus Corridor Scheme

Compulsory Purchase Order

**Site Notices** 

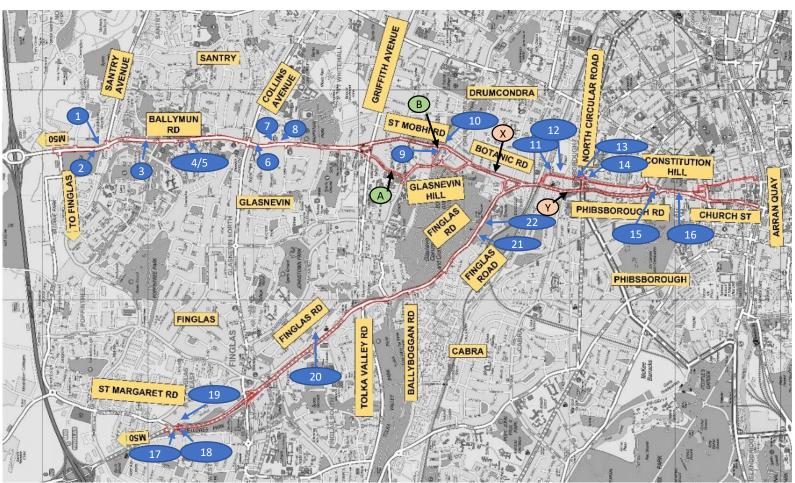


SUSTAINABLE TRANSPORT FOR A BETTER CITY.



## 1. Ballymun / Finglas to City Centre Proposed Location for Site Notices

This document has been prepared to outline the locations for site notices along the Ballymun / Finglas to City Centre Core Bus Corridor (CBC) Scheme as part of the CPO application. The following locations are proposed:



Legend:
DCC Plot
Public RoW
Multi-Plot



ID	CPO Ref	Description	Number / Location of 1 notice	Placement and Quantum
1	1001(05).1i	Open space at Santry Avenue	1 No. Notice at the corner of Ballymun Road / Santry Avenue Junction	1 Notice to be attached to Public Lighting Column
2	1001(03).1h, 1001(04).2h	Open space at Balbutcher Lane	1 No. Notice at the corner of Ballymun Road / Balbutcher Lane Junction	1 Notice to be attached to the Public Lighting Column facing Ballymun Road

ID	CPO Ref	Description	Number / Location of 1 notice	Placement and Quantum
3	1001(01).1i, 1001(02).2i	Open space at Ballymun Road	1 No. Notice at entrance to public open area	1 notice to be attached to railing behind public lighting column
4	1002(1).1i, 1002(3).2i	Open space at Scoil an tSeachtar Laoch	1 No. Notice adjacent to Bus Stop 93 on Ballymun Road (Northbound)	1 notice to be attached to Public Lighting Column

ID	CPO Ref	Description	Number / Location of 1 notice	Placement and Quantum
5	1002(2).1i, 1002(4).2i	Open space at CDETB Youth Reach	1 No. Notice on Ballymun Road (Northbound), Opposite Shanliss Road	1 notice to be attached to Public Lighting Column
6	1003(1).1i, 1003(2).2i	Open space at Our Lady of Victories Infant School	1 No. Notice adjacent to Stop 91 on Ballymun Road (Northbound)	1 notice to be attached to Public Lighting Column

ID	CPO Ref	Description	Number / Location of 1 notice	Placement and Quantum
7	1001(08).1i, 1001(09).2i	Open space at Albert College Grove	1 No. Notice on Ballymun Road (Southbound), just north of the path to Albert College Grove.	1 notice to be attached to Public Lighting Column
8	1001(06).1i, 1001(07).2i	Open space at Albert College Lawn	1 No. Notice just north of the path to Albert College Lawn.	1 notice to be attached to Public Lighting Column

ID	CPO Ref	Description	Number / Location of 1 notice	Placement and Quantum
9	1001(10).1i	Open space at St. Mobhi Drive	1 No. Notice at St Mobhi Drive	1 notice to be attached to telecom pole
10	1001(11).2i	Tolka Riverbank walk at entrance to Arthur Griffith Park, St. Mobhi Road	1 No. Notice at St Mobhi Road	1 notice to be attached to railing
11	1008(1).1i	Open space at Royal Canal Bank, Phibsborough	1 No. Notice at Royal Canal Bank	1 notice to be attached to pole

ID	CPO Ref	Description	Number / Location of 1 notice	Placement and Quantum
12	1008(2).1i	Open space at Royal Canal Bank, Phibsborough	1 No. Notice at Royal Canal Bank	Notice to be driven into grassed area, with sign facing the public road
13	1022(1).1i	Phibsborough Library, Blaquiere Bridge, North Circular Road	1 No. Notice at Phibsborough Library	1 notice to be attached to railing

ID	CPO Ref	Description	Number / Location of 1 notice	Placement and Quantum
14	1020(1).1i	Blessington Street Park, Blaquiere Bridge, North Circular Road	1 No. Notice at Blessington Street Park	1 notice to be attached to railing
15	1025(1).1h	Open space at Broadstone	1 No. Notice on Phibsborough Road	Notice to be attached to railing
16	1023(1).2i	Ground at Constitution Hill Flats	1 No. Notice at Constitution Hill Flats	1 notice to be attached to railing

ID	CPO Ref	Description	Number / Location of 1 notice	Placement and Quantum
17	1001(13).2i	Open space at Casement Road, Finglas	1 No. Notice at Casement Road	1 notice to be attached to railing
18	1001(12).1i	Open space at Mellowes Park, Finglas	1 No. Notice in Mellowes Park	1 notice to be driven into grassed area, with signs facing the public footpath

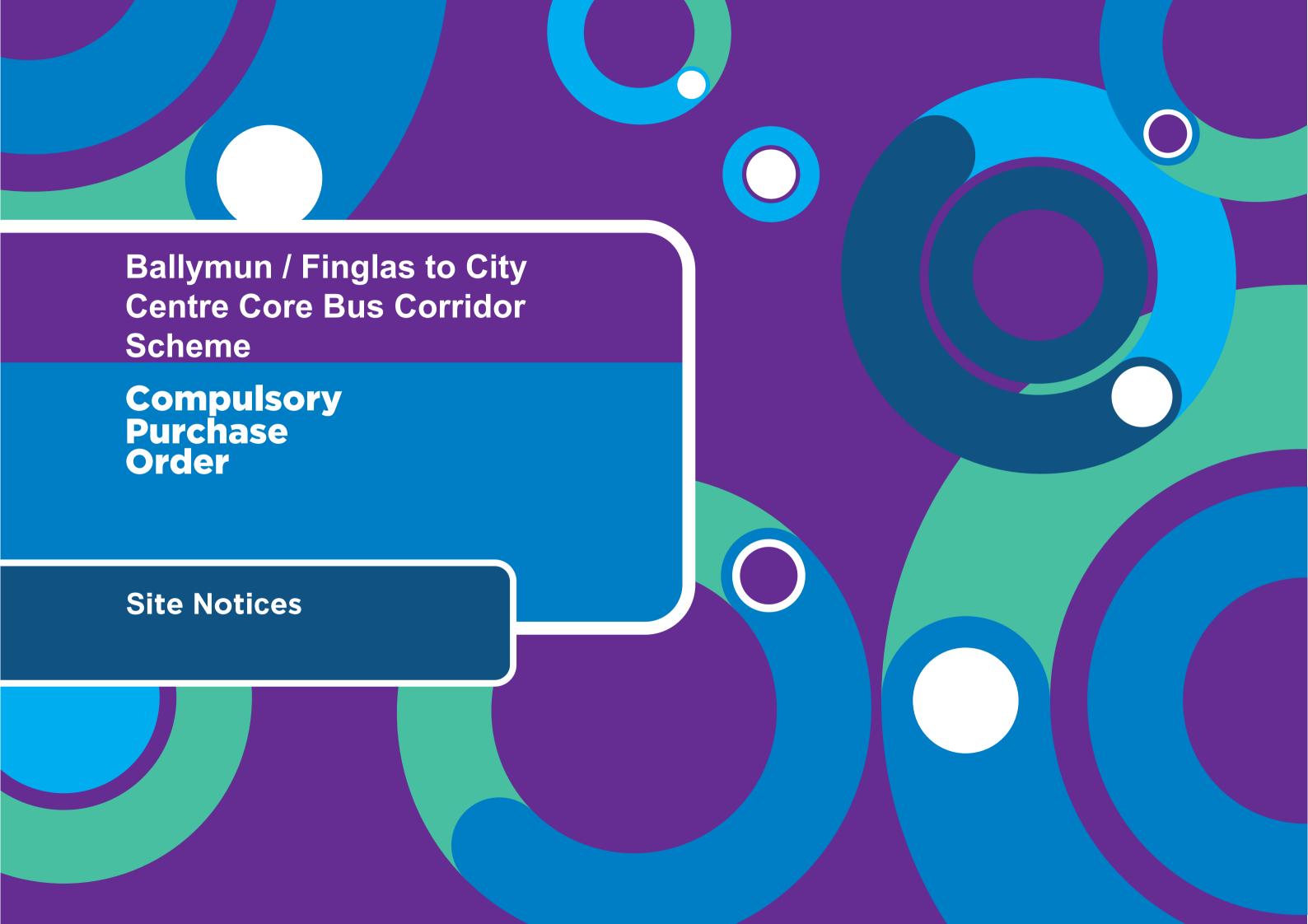
ID	CPO Ref	Description	Number / Location of 1 notice	Placement and Quantum
19	1001(14).1i	Ground at North Road, Finglas	1 No. Notice at North Road	1 notice to be attached to Gate
20	1027(1).2i	Open space at Finglas Place, Finglas	No. Notice at Finglas Place	1 notice to be driven into grassed area, with signs facing the public footpath

ID	CPO Ref	Description	Number / Location of 1 notice	Placement and Quantum
21	1001(17).2i	Open space at Claremont Lawns, Finglas Road, Glasnevin	1 No. Notice at Claremont Lawns open area	1 notice to be attached to signage post
22	1001(15).1i, 1001(16).2i	Open space at Finglas Road, Finglas Road, Glasnevin	1 no. Notice within the open area at Finglas Road	1 notice to be attached to Public Lighting Column

ID	CPO Ref	Description	Number / Location of 1 notice	Placement and Quantum
23 & 24	BA1	Ballymun Road (south) – Permanent restriction on right of way	2 No. notices at Claremont Avenue and Church Avenue junctions	Notice to be fixed to wall
				Notice to be attached to Public Lighting Column

ID	CPO Ref	Description	Number / Location of 1 notice	Placement and Quantum
25	BB1	Eastbound approach along St Mobhi Drive to St Mobhi Road	1 No. Notice at St Mobhi Drive	1 notice to be attached to Public Lighting
			I No. Notice at St Woodil Drive	Column Column
26	1014(1).1h, 1014(2).2h	Botanic Business Centre Car Park	1 No. notice at entrance to car park	Notice to be attached to Public Lighting Column

ID	CPO Ref	Description	Number / Location of 1 notice	Placement and Quantum
27	1021(1).1c, 1021(2).2c	Phibsborough Shopping Centre Car Park		Sting Tu Buffet (Nale Gar
			1 No. Notice at entrance to car park	1 notice to be attached to Parking Info signage Pole











NOTICE IS HEREBY GIVEN THAT THE NATIONAL TRANSPORT AUTHORITY HAS MADE:

# THE NATIONAL TRANSPORT AUTHORITY BALLYMUN/FINGLAS TO CITY CENTRE CORE BUS CORRIDOR SCHEME COMPULSORY PURCHASE ORDER 2022

WHICH IS BEING SUBMITTED TO AN BORD PLEANÁLA FOR CONFIRMATION

IF CONFIRMED, THIS ORDER WILL AUTHORISE THE NATIONAL TRANSPORT AUTHORITY TO ACQUIRE COMPULSORILY THE FOLLOWING LAND AS DESCRIBED IN PART I AND PART II OF THE SCHEDULE (SEE CORRESPONDING MAP ADJACENT) FOR THE PURPOSES OF CONSTRUCTION OF THE BALLYMUN/FINGLAS TO CITY CENTRE CORE BUS CORRIDOR SCHEME FOR THE PURPOSES OF FACILITATING PUBLIC TRANSPORT, AND TOGETHER WITH ALL ANCILLARY AND CONSEQUENTIAL WORKS ASSOCIATED THEREWITH.

A copy of the National Transport Authority Ballymun/Finglas to City Centre Core Bus Corridor Scheme Compulsory Purchase Order 2022 and the deposited maps may be inspected at the following locations on working days during the opening hours listed below from **Tuesday 20<sup>th</sup> September 2022 to Tuesday 15<sup>th</sup> November 2022**.

National Transport Authority
Dún Scéine
Harcourt Lane
Dublin 2, D02 WT20

Opening Hours Monday to Friday 9:15 to 16:00 An Bord Pleanála 64 Marlborough Street Dublin 1, D01 V902

Opening Hours Monday to Friday 9:15 to 17:30

A copy of this Order and the deposited maps are also available for inspection on the National Transport Authority website for the Ballymun/Finglas to City Centre Core Bus Corridor Scheme at: <a href="https://www.ballymunfinglasscheme.ie">www.ballymunfinglasscheme.ie</a>

Any parties with an interest in these lands may make an objection which must state in writing the grounds of the objection in relation to the Order to An Bord Pleanála (Strategic Infrastructure Division), 64 Marlborough Street, Dublin 1, D01 V902, so as to reach the said board before 5.30pm on 15<sup>th</sup> November 2022.

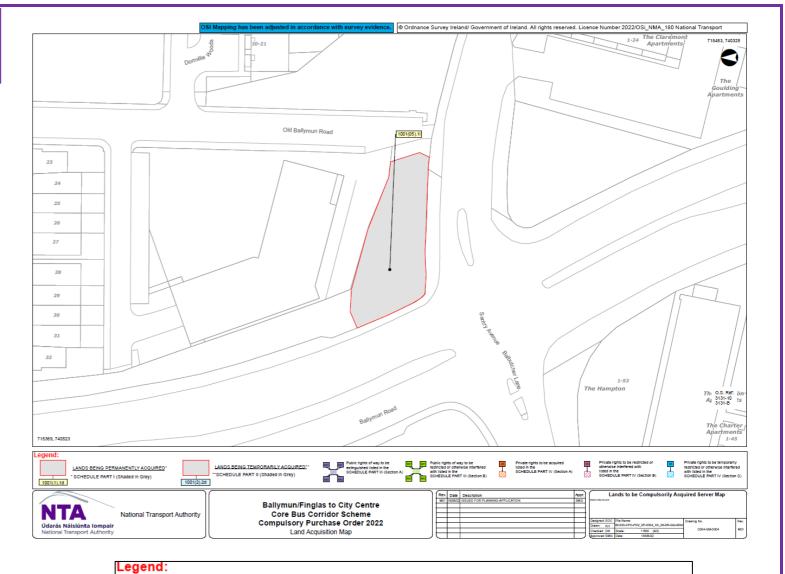
Additional information in relation to the Ballymun/Finglas to City Centre Core Bus Corridor Scheme including a copy of the Environmental Impact Assessment Report (EIAR) and the Natura Impact Statement (NIS) are also available at the above location for inspection and/or purchase (in the case of the EIAR/NIS) and for inspection and downloading on the above mentioned website. Submissions may be made in writing to An Bord Pleanála in relation to (i) the likely effects on the environment of the proposed road development, (ii) the implications of the proposed road development for proper planning and sustainable development in the area in which it is proposed to situate the proposed road development and (iii) the likely significant effects of the proposed road development on European Sites between TUESDAY 20<sup>TH</sup> SEPTEMBER 2022 TO TUESDAY 15<sup>TH</sup> NOVEMBER 2022.

SIGNED: Hide Sally

AIDAN GALLAGHER, Head of Bus Connects Dublin Infrastructure,

National Transport Authority

DATE OF ERECTION OF SITE NOTICE: 20th of September 2022





1001(2).2d

LANDS BEING PERMANENTLY ACQUIRED\*

SCHEDULE PART I (Shaded in Grey)

1001(1).1d

LANDS BEING TEMPORARILY ACQUIRED\*

SCHEDULE PART II (Shaded in Grey)







# NATIONAL TRANSPORT AUTHORITY BALLYMUN/FINGLAS TO CITY CENTRE CORE BUS CORRIDOR SCHEME COMPULSORY PURCHASE ORDER 2022 SITE NOTICE

NOTICE IS HEREBY GIVEN THAT THE NATIONAL TRANSPORT AUTHORITY HAS MADE:

# THE NATIONAL TRANSPORT AUTHORITY BALLYMUN/FINGLAS TO CITY CENTRE CORE BUS CORRIDOR SCHEME COMPULSORY PURCHASE ORDER 2022

WHICH IS BEING SUBMITTED TO AN BORD PLEANÁLA FOR CONFIRMATION

IF CONFIRMED, THIS ORDER WILL AUTHORISE THE NATIONAL TRANSPORT AUTHORITY TO ACQUIRE COMPULSORILY THE FOLLOWING LAND AS DESCRIBED IN PART I AND PART II OF THE SCHEDULE (SEE CORRESPONDING MAP ADJACENT) FOR THE PURPOSES OF CONSTRUCTION OF THE BALLYMUN/FINGLAS TO CITY CENTRE CORE BUS CORRIDOR SCHEME FOR THE PURPOSES OF FACILITATING PUBLIC TRANSPORT, AND TOGETHER WITH ALL ANCILLARY AND CONSEQUENTIAL WORKS ASSOCIATED THEREWITH.

A copy of the National Transport Authority Ballymun/Finglas to City Centre Core Bus Corridor Scheme Compulsory Purchase Order 2022 and the deposited maps may be inspected at the following locations on working days during the opening hours listed below from **Tuesday 20<sup>th</sup> September 2022 to Tuesday 15<sup>th</sup> November 2022**.

National Transport Authority
Dún Scéine
Harcourt Lane
Dublin 2, D02 WT20

Opening Hours Monday to Friday 9:15 to 16:00 An Bord Pleanála 64 Marlborough Street Dublin 1, D01 V902

Opening Hours Monday to Friday 9:15 to 17:30

A copy of this Order and the deposited maps are also available for inspection on the National Transport Authority website for the Ballymun/Finglas to City Centre Core Bus Corridor Scheme at: www.ballymunfinglasscheme.ie

Any parties with an interest in these lands may make an objection which must state in writing the grounds of the objection in relation to the Order to An Bord Pleanála (Strategic Infrastructure Division), 64 Marlborough Street, Dublin 1, D01 V902, so as to reach the said board before 5.30pm on 15<sup>th</sup> November 2022.

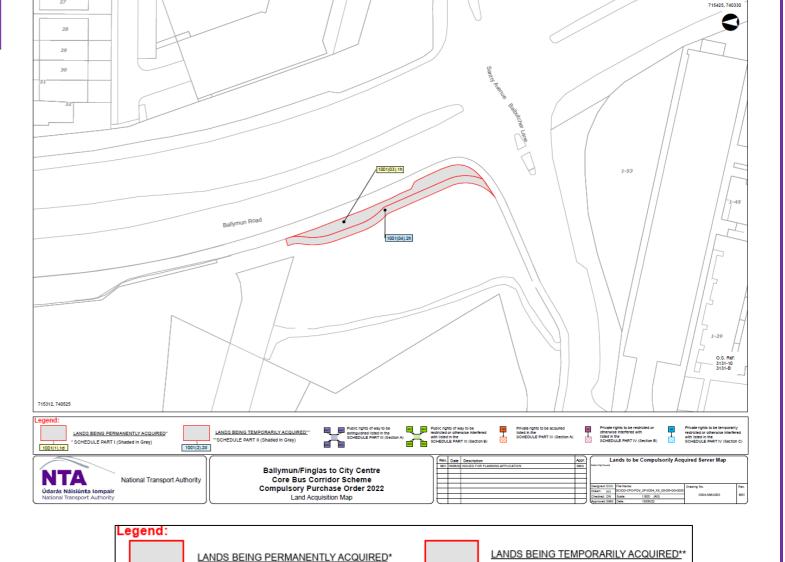
Additional information in relation to the Ballymun/Finglas to City Centre Core Bus Corridor Scheme including a copy of the Environmental Impact Assessment Report (EIAR) and the Natura Impact Statement (NIS) are also available at the above location for inspection and/or purchase (in the case of the EIAR/NIS) and for inspection and downloading on the above mentioned website. Submissions may be made in writing to An Bord Pleanála in relation to (i) the likely effects on the environment of the proposed road development, (ii) the implications of the proposed road development for proper planning and sustainable development in the area in which it is proposed to situate the proposed road development and (iii) the likely significant effects of the proposed road development on European Sites between TUESDAY 20<sup>TH</sup> SEPTEMBER 2022 TO TUESDAY 15<sup>TH</sup> NOVEMBER 2022.

SIGNED:

National Transport Authority

AIDAN GALLAGHER, Head of Bus Connects Dublin Infrastructure,

DATE OF ERECTION OF SITE NOTICE: 20th of September 2022



Land other	SCHEDULEPART I  Lands Being Permanently Acquired  Land other than land consisting of a house or houses unfit for human habitation and not capable of being rendered fit for human habitation at reasonable										
N	expense										
Number on	Quantity	, Description, and situation of land	Owners or Reputed Owners	Lessees or Reputed Lessees	Occupiers						
map											
deposited at											
NTA											
1001(03).1h	Area (Ha):	0.01338	Dublin City Council,	None	Owner(s)						
	Area (m2):	133.8	Civic Offices,								
	Description:	Zoned	Wood Quay,								
	County:	Dublin	Dublin 8,								
	Address:	Plot at corner of Balbutcher Lane and	D08 RF3F								

1001(2).2d

SCHEDULE PART I (Shaded in Grey)

1001(1).1d

\*SCHEDULE PART II (Shaded in Grey)

## SCHEDULE PART II

Lands Being Temporarily Acquired

Land other than land consisting of a house or houses unfit for human habitation and not capable of being rendered fit for human habitation at reasonable exp

Number on	Quantity	, Description, and situation of land	Owners or Reputed Owners	Lessees or Reputed Lessees	Occupiers
map					
deposited at					
NTA					
1001(04).2h	Area (Ha):	0.01185	Dublin City Council,	None	Owner(s)
	Area (m2):	118.5	Civic Offices,		
	Description:	Zoned	Wood Quay,		
	County:	Dublin	Dublin 8,		
	Address:	Plot at corner of Balbutcher Lane and	D08 RF3F		
		Ballymun Road, Dublin 11			
		Ballymun Road, Dublin 11			







# NATIONAL TRANSPORT AUTHORITY BALLYMUN/FINGLAS TO CITY CENTRE CORE BUS CORRIDOR SCHEME COMPULSORY PURCHASE ORDER 2022 SITE NOTICE

NOTICE IS HEREBY GIVEN THAT THE NATIONAL TRANSPORT AUTHORITY HAS MADE:

# THE NATIONAL TRANSPORT AUTHORITY BALLYMUN/FINGLAS TO CITY CENTRE CORE BUS CORRIDOR SCHEME COMPULSORY PURCHASE ORDER 2022

WHICH IS BEING SUBMITTED TO AN BORD PLEANÁLA FOR CONFIRMATION

IF CONFIRMED, THIS ORDER WILL AUTHORISE THE NATIONAL TRANSPORT AUTHORITY TO ACQUIRE COMPULSORILY THE FOLLOWING LAND AS DESCRIBED IN PART I AND PART II OF THE SCHEDULE (SEE CORRESPONDING MAP ADJACENT) FOR THE PURPOSES OF CONSTRUCTION OF THE BALLYMUN/FINGLAS TO CITY CENTRE CORE BUS CORRIDOR SCHEME FOR THE PURPOSES OF FACILITATING PUBLIC TRANSPORT, AND TOGETHER WITH ALL ANCILLARY AND CONSEQUENTIAL WORKS ASSOCIATED THEREWITH.

A copy of the National Transport Authority Ballymun/Finglas to City Centre Core Bus Corridor Scheme Compulsory Purchase Order 2022 and the deposited maps may be inspected at the following locations on working days during the opening hours listed below from **Tuesday 20<sup>th</sup> September 2022 to Tuesday 15<sup>th</sup> November 2022**.

National Transport Authority
Dún Scéine
Harcourt Lane
Dublin 2, D02 WT20

Opening Hours Monday to Friday 9:15 to 16:00 An Bord Pleanála 64 Marlborough Street Dublin 1, D01 V902

Opening Hours Monday to Friday 9:15 to 17:30

A copy of this Order and the deposited maps are also available for inspection on the National Transport Authority website for the Ballymun/Finglas to City Centre Core Bus Corridor Scheme at: <a href="https://www.ballymunfinglasscheme.ie">www.ballymunfinglasscheme.ie</a>

Any parties with an interest in these lands may make an objection which must state in writing the grounds of the objection in relation to the Order to An Bord Pleanála (Strategic Infrastructure Division), 64 Marlborough Street, Dublin 1, D01 V902, so as to reach the said board before 5.30pm on 15<sup>th</sup> November 2022.

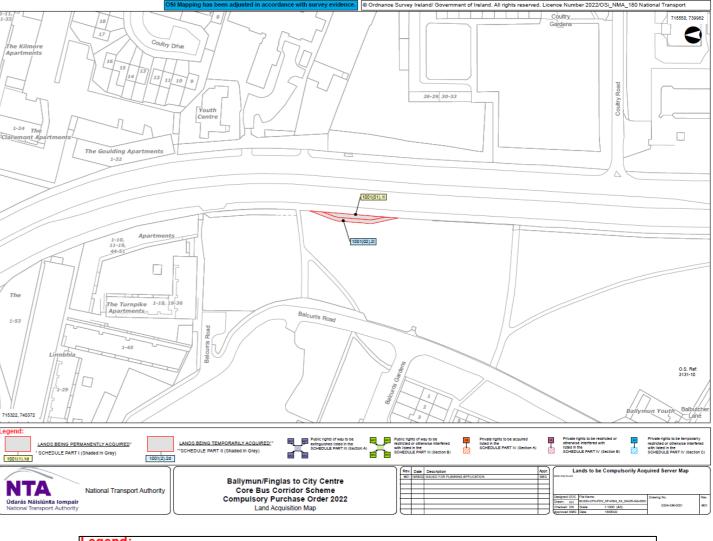
Additional information in relation to the Ballymun/Finglas to City Centre Core Bus Corridor Scheme including a copy of the Environmental Impact Assessment Report (EIAR) and the Natura Impact Statement (NIS) are also available at the above location for inspection and/or purchase (in the case of the EIAR/NIS) and for inspection and downloading on the above mentioned website. Submissions may be made in writing to An Bord Pleanála in relation to (i) the likely effects on the environment of the proposed road development, (ii) the implications of the proposed road development for proper planning and sustainable development in the area in which it is proposed to situate the proposed road development and (iii) the likely significant effects of the proposed road development on European Sites between TUESDAY 20<sup>TH</sup> SEPTEMBER 2022 TO TUESDAY 15<sup>TH</sup> NOVEMBER 2022.

SIGNED:

National Transport Authority

AIDAN GALLAGHER, Head of Bus Connects Dublin Infrastructure,

DATE OF ERECTION OF SITE NOTICE: 20th of September 2022





### SCHEDULE PART I

Lands Being Permanently Acquired

H	Land onle	er man fand con	sisting of a nouse of nouses until for numa	n nabitation and not capable of be	ing rendered in for numan habit	ation at reasonable expense
	Number on	Quantity, Description, and situation of land		Owners or Reputed Owners	Lessees or Reputed Lessees	Occupiers
	map					
	deposited at					
	NTA					
	1001(01).1i	Area (Ha):	0.00603	Dublin City Council,	None	Owner(s)
		Area (m2):	60.3	Civic Offices,		
		Description:	Community	Wood Quay,		
		County:	Dublin	Dublin 8,		
		Address:	Plot between Balcurris Road and	D08 RF3F		
			Ballymun Road, Dublin 11			

#### SCHEDULE PART II

**Lands Being Temporarily Acquired** 

Land other than land consisting of a house or houses unfit for human habitation and not capable of being rendered fit for human habitation at reasonable expenses.

Number on map deposited at NTA

Civic Offices,

Wood Ouav.

Dublin 8.

D08 RF3F

Dublin City Council,

Area (Ha):

Area (m2):

Description

County: Address:

1001(02).2i

0.00847

Community Dublin

Plot between Balcurris Road and







# NATIONAL TRANSPORT AUTHORITY BALLYMUN/FINGLAS TO CITY CENTRE CORE BUS CORRIDOR SCHEME COMPULSORY PURCHASE ORDER 2022 SITE NOTICE

NOTICE IS HEREBY GIVEN THAT THE NATIONAL TRANSPORT AUTHORITY HAS MADE:

# THE NATIONAL TRANSPORT AUTHORITY BALLYMUN/FINGLAS TO CITY CENTRE CORE BUS CORRIDOR SCHEME COMPULSORY PURCHASE ORDER 2022

WHICH IS BEING SUBMITTED TO AN BORD PLEANÁLA FOR CONFIRMATION

IF CONFIRMED, THIS ORDER WILL AUTHORISE THE NATIONAL TRANSPORT AUTHORITY TO ACQUIRE COMPULSORILY THE FOLLOWING LAND AS DESCRIBED IN PART I AND PART II OF THE SCHEDULE (SEE CORRESPONDING MAP ADJACENT) FOR THE PURPOSES OF CONSTRUCTION OF THE BALLYMUN/FINGLAS TO CITY CENTRE CORE BUS CORRIDOR SCHEME FOR THE PURPOSES OF FACILITATING PUBLIC TRANSPORT, AND TOGETHER WITH ALL ANCILLARY AND CONSEQUENTIAL WORKS ASSOCIATED THEREWITH.

A copy of the National Transport Authority Ballymun/Finglas to City Centre Core Bus Corridor Scheme Compulsory Purchase Order 2022 and the deposited maps may be inspected at the following locations on working days during the opening hours listed below from **Tuesday 20<sup>th</sup> September 2022 to Tuesday 15<sup>th</sup> November 2022**.

National Transport Authority
Dún Scéine
Harcourt Lane
Dublin 2, D02 WT20

Opening Hours Monday to Friday 9:15 to 16:00 An Bord Pleanála 64 Marlborough Street Dublin 1, D01 V902

Opening Hours Monday to Friday 9:15 to 17:30

A copy of this Order and the deposited maps are also available for inspection on the National Transport Authority website for the Ballymun/Finglas to City Centre Core Bus Corridor Scheme at: <a href="https://www.ballymunfinglasscheme.ie">www.ballymunfinglasscheme.ie</a>

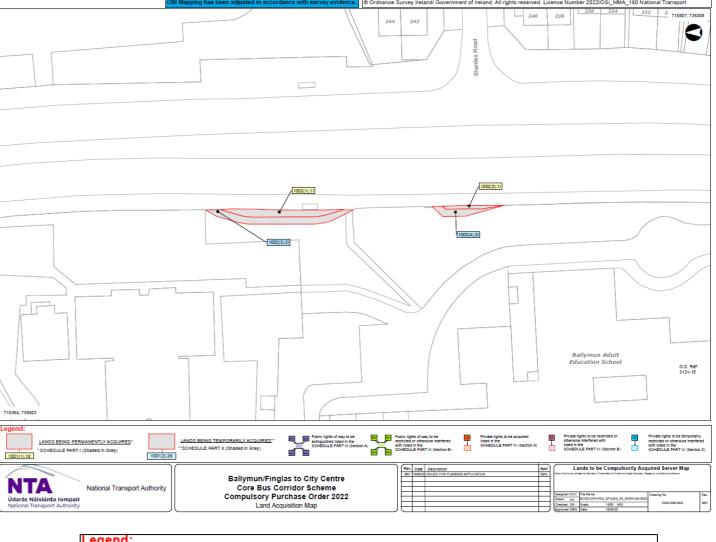
Any parties with an interest in these lands may make an objection which must state in writing the grounds of the objection in relation to the Order to An Bord Pleanála (Strategic Infrastructure Division), 64 Marlborough Street, Dublin 1, D01 V902, so as to reach the said board before 5.30pm on 15<sup>th</sup> November 2022.

Additional information in relation to the Ballymun/Finglas to City Centre Core Bus Corridor Scheme including a copy of the Environmental Impact Assessment Report (EIAR) and the Natura Impact Statement (NIS) are also available at the above location for inspection and/or purchase (in the case of the EIAR/NIS) and for inspection and downloading on the above mentioned website. Submissions may be made in writing to An Bord Pleanála in relation to (i) the likely effects on the environment of the proposed road development, (ii) the implications of the proposed road development for proper planning and sustainable development in the area in which it is proposed to situate the proposed road development and (iii) the likely significant effects of the proposed road development on European Sites between TUESDAY 20<sup>TH</sup> SEPTEMBER 2022 TO TUESDAY 15<sup>TH</sup> NOVEMBER 2022.

SIGNED: National Transport Authority

AIDAN GALLAGHER, Head of Bus Connects Dublin Infrastructure,

DATE OF ERECTION OF SITE NOTICE: 20th of September 2022



# LANDS BEING PERMANENTLY ACQUIRED\* \* SCHEDULE PART I (Shaded in Grey) LANDS BEING TEMPORARILY ACQUIRED\* \*\*SCHEDULE PART II (Shaded in Grey)

### SCHEDULE |PART I

Lands Being Permanently Acquired

E Land oth	er than land cor	sisting of a house or houses unfit for huma	n habitation and not capable of be	ing rendered fit for human habit	ation at reasonable expense
Number on	ber on Quantity, Description, and situation of land		Owners or Reputed Owners	Lessees or Reputed Lessees	Occupiers
map					
deposited at					
NTA					
1002(1).1i	Area (Ha):	0.00542	Dublin City Council,	None	Ballymun Youth Reach,
	Area (m2):	54.2	Civic Offices,		Beside Library,
	Description:	Community	Wood Quay,		Ballymun Road,
	County:	Dublin	Dublin 8,		Dublin 11
	Address:	Grass verge to front of City of Dublin	D08 RF3F		
		Education and Training Board & Scoil			
		an tSeachtar Laoch, Ballymun Road,			
		Dublin 11			

### SCHEDULE PART II

Lands Being Temporarily Acquired

Number on map	er than land consisting of a house or houses unfit for huma  Quantity, Description, and situation of land		Owners or Reputed Owners	Lessees or Reputed Lessees	Occupiers
deposited at NTA					
1002(3).2i	Area (Ha):	0.00728	Dublin City Council,	None	Ballymun Youth Reach,
	Area (m2):	72.8	Civic Offices,		Beside Library,
	Description:	Community	Wood Quay,		Ballymun Road,
	County:	Dublin	Dublin 8,		Dublin 11
	Address:	Grass verge to front of City of Dublin	D08 RF3F		
		Education and Training Board & Scoil			
		an tSeachtar Laoch, Ballymun Road,			
		Dublin 11			







# NATIONAL TRANSPORT AUTHORITY BALLYMUN/FINGLAS TO CITY CENTRE CORE BUS CORRIDOR SCHEME COMPULSORY PURCHASE ORDER 2022 SITE NOTICE

NOTICE IS HEREBY GIVEN THAT THE NATIONAL TRANSPORT AUTHORITY HAS MADE:

# THE NATIONAL TRANSPORT AUTHORITY BALLYMUN/FINGLAS TO CITY CENTRE CORE BUS CORRIDOR SCHEME COMPULSORY PURCHASE ORDER 2022

WHICH IS BEING SUBMITTED TO AN BORD PLEANÁLA FOR CONFIRMATION

IF CONFIRMED, THIS ORDER WILL AUTHORISE THE NATIONAL TRANSPORT AUTHORITY TO ACQUIRE COMPULSORILY THE FOLLOWING LAND AS DESCRIBED IN PART I AND PART II OF THE SCHEDULE (SEE CORRESPONDING MAP ADJACENT) FOR THE PURPOSES OF CONSTRUCTION OF THE BALLYMUN/FINGLAS TO CITY CENTRE CORE BUS CORRIDOR SCHEME FOR THE PURPOSES OF FACILITATING PUBLIC TRANSPORT, AND TOGETHER WITH ALL ANCILLARY AND CONSEQUENTIAL WORKS ASSOCIATED THEREWITH.

A copy of the National Transport Authority Ballymun/Finglas to City Centre Core Bus Corridor Scheme Compulsory Purchase Order 2022 and the deposited maps may be inspected at the following locations on working days during the opening hours listed below from **Tuesday 20<sup>th</sup> September 2022 to Tuesday 15<sup>th</sup> November 2022**.

National Transport Authority
Dún Scéine
Harcourt Lane
Dublin 2, D02 WT20

Opening Hours Monday to Friday 9:15 to 16:00 An Bord Pleanála 64 Marlborough Street Dublin 1, D01 V902

Opening Hours Monday to Friday 9:15 to 17:30

A copy of this Order and the deposited maps are also available for inspection on the National Transport Authority website for the Ballymun/Finglas to City Centre Core Bus Corridor Scheme at: <a href="https://www.ballymunfinglasscheme.ie">www.ballymunfinglasscheme.ie</a>

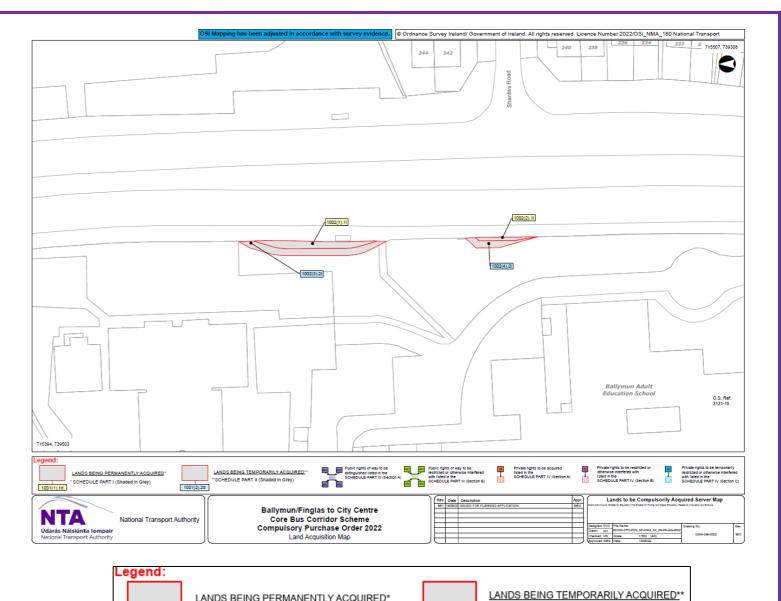
Any parties with an interest in these lands may make an objection which must state in writing the grounds of the objection in relation to the Order to An Bord Pleanála (Strategic Infrastructure Division), 64 Marlborough Street, Dublin 1, D01 V902, so as to reach the said board before 5.30pm on 15<sup>th</sup> November 2022.

Additional information in relation to the Ballymun/Finglas to City Centre Core Bus Corridor Scheme including a copy of the Environmental Impact Assessment Report (EIAR) and the Natura Impact Statement (NIS) are also available at the above location for inspection and/or purchase (in the case of the EIAR/NIS) and for inspection and downloading on the above mentioned website. Submissions may be made in writing to An Bord Pleanála in relation to (i) the likely effects on the environment of the proposed road development, (ii) the implications of the proposed road development for proper planning and sustainable development in the area in which it is proposed to situate the proposed road development and (iii) the likely significant effects of the proposed road development on European Sites between TUESDAY 20<sup>TH</sup> SEPTEMBER 2022 TO TUESDAY 15<sup>TH</sup> NOVEMBER 2022.

SIGNED: National Transport Authority

AIDAN GALLAGHER, Head of Bus Connects Dublin Infrastructure,

DATE OF ERECTION OF SITE NOTICE: 20th of September 2022



## SCHEDULE PART I

1001(2).2d

\*SCHEDULE PART II (Shaded in Grey)

#### Lands Being Permanently Acquired

SCHEDULE PART I (Shaded in Grey)

1001(1).1d

+	Land othe	er man iand con	sisting of a nouse of nouses until for numar	n nabitation and not capable of be	ing rendered iit for numan nabit	ation at reasonable expense
	Number on	Quantity	, Description, and situation of land	Owners or Reputed Owners	Lessees or Reputed Lessees	Occupiers
	map					
	deposited at					
	NTA					
	1002(2).1i	Area (Ha):	0.00121	Dublin City Council,	None	Ballymun Youth Reach,
		Area (m2):	12.1	Civic Offices,		Beside Library,
		Description:	Community	Wood Quay,		Ballymun Road,
		County:	Dublin	Dublin 8,		Dublin 11
		Address:	Grass verge to front of City of Dublin	D08 RF3F		
			Education and Training Board & Scoil			
			an tSeachtar Laoch, Ballymun Road,			
			Dublin 11			

### SCHEDULE PART II

Lands Being Temporarily Acquired

Land other than land consisting of a house or houses unfit for human habitation and not capable of being rendered fit for human habitation at reasonable exp  Number on Quantity, Description, and situation of land Owners or Reputed Owners Lessees or Reputed Lessees Occupiers					
map deposited at NTA	Quantity	, Description, and situation of land	Owners or Reputed Owners	Lessees or Reputed Lessees	Occupiers
1002(4).2i	Area (Ha): Area (m2): Description: County: Address:	0.00252 25.2 Community Dublin Grass verge to front of City of Dublin Education and Training Board & Scoil an (Seachtar Laoch, Ballymun Road, Dublin 11	Dublin City Council, Civic Offices, Wood Quay, Dublin 8, D08 RF3F	None	Ballymun Youth Reach, Beside Library, Ballymun Road, Dublin 11









NOTICE IS HEREBY GIVEN THAT THE NATIONAL TRANSPORT AUTHORITY HAS MADE:

# THE NATIONAL TRANSPORT AUTHORITY BALLYMUN/FINGLAS TO CITY CENTRE CORE BUS CORRIDOR SCHEME COMPULSORY PURCHASE ORDER 2022

WHICH IS BEING SUBMITTED TO AN BORD PLEANÁLA FOR CONFIRMATION

IF CONFIRMED, THIS ORDER WILL AUTHORISE THE NATIONAL TRANSPORT AUTHORITY TO ACQUIRE COMPULSORILY THE FOLLOWING LAND AS DESCRIBED IN PART I AND PART II OF THE SCHEDULE (SEE CORRESPONDING MAP ADJACENT) FOR THE PURPOSES OF CONSTRUCTION OF THE BALLYMUN/FINGLAS TO CITY CENTRE CORE BUS CORRIDOR SCHEME FOR THE PURPOSES OF FACILITATING PUBLIC TRANSPORT, AND TOGETHER WITH ALL ANCILLARY AND CONSEQUENTIAL WORKS ASSOCIATED THEREWITH.

A copy of the National Transport Authority Ballymun/Finglas to City Centre Core Bus Corridor Scheme Compulsory Purchase Order 2022 and the deposited maps may be inspected at the following locations on working days during the opening hours listed below from **Tuesday 20<sup>th</sup> September 2022 to Tuesday 15<sup>th</sup> November 2022**.

National Transport Authority
Dún Scéine
Harcourt Lane
Dublin 2, D02 WT20

Opening Hours Monday to Friday 9:15 to 16:00 An Bord Pleanála 64 Marlborough Street Dublin 1, D01 V902

Opening Hours Monday to Friday 9:15 to 17:30

A copy of this Order and the deposited maps are also available for inspection on the National Transport Authority website for the Ballymun/Finglas to City Centre Core Bus Corridor Scheme at: <a href="https://www.ballymunfinglasscheme.ie">www.ballymunfinglasscheme.ie</a>

Any parties with an interest in these lands may make an objection which must state in writing the grounds of the objection in relation to the Order to An Bord Pleanála (Strategic Infrastructure Division), 64 Marlborough Street, Dublin 1, D01 V902, so as to reach the said board before 5.30pm on 15<sup>th</sup> November 2022.

Additional information in relation to the Ballymun/Finglas to City Centre Core Bus Corridor Scheme including a copy of the Environmental Impact Assessment Report (EIAR) and the Natura Impact Statement (NIS) are also available at the above location for inspection and/or purchase (in the case of the EIAR/NIS) and for inspection and downloading on the above mentioned website. Submissions may be made in writing to An Bord Pleanála in relation to (i) the likely effects on the environment of the proposed road development, (ii) the implications of the proposed road development for proper planning and sustainable development in the area in which it is proposed to situate the proposed road development and (iii) the likely significant effects of the proposed road development on European Sites between TUESDAY 20<sup>TH</sup> SEPTEMBER 2022 TO TUESDAY 15<sup>TH</sup> NOVEMBER 2022.

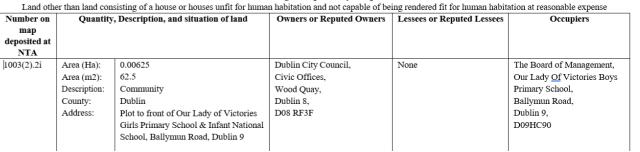
SIGNED:

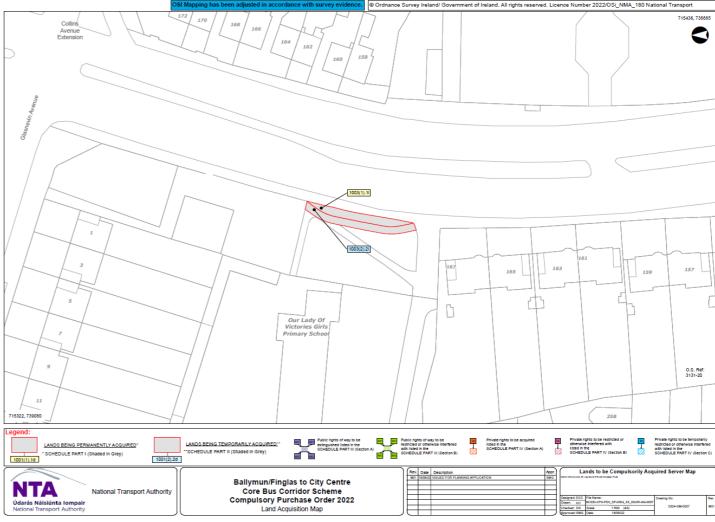
National Transport Authority


AIDAN GALLAGHER, Head of Bus Connects Dublin Infrastructure,

DATE OF ERECTION OF SITE NOTICE: 20th of September 2022

SCHEDULE
PART II
Lands Being Temporarily Acquired
Land other than land consisting of a house or houses unfit for human habitation and not capable of being







### SCHEDULE PART I

## Lands Being Permanently Acquired Land other than land consisting of a house or houses unfit for human habitation and not capable of being rendered fit for human habitation at reasonable expens

Number on	Quantity	, Description, and situation of land	Owners or Reputed Owners	Lessees or Reputed Lessees	Occupiers
map					
deposited at					
NTA					
1003(1).1i	Area (Ha):	0.00554	Dublin City Council,	None	The Board of Management,
	Area (m2):	55.4	Civic Offices,		Our Lady Of Victories Boys
	Description:	Community	Wood Quay,		Primary School,
	County:	Dublin	Dublin 8,		Ballymun Road,
	Address:	Plot to front of Our Lady of Victories	D08 RF3F		Dublin 9,
		Girls Primary School & Infant National			D09HC90
		School, Ballymun Road, Dublin 9			









NOTICE IS HEREBY GIVEN THAT THE NATIONAL TRANSPORT AUTHORITY HAS MADE:

# THE NATIONAL TRANSPORT AUTHORITY BALLYMUN/FINGLAS TO CITY CENTRE CORE BUS CORRIDOR SCHEME COMPULSORY PURCHASE ORDER 2022

WHICH IS BEING SUBMITTED TO AN BORD PLEANÁLA FOR CONFIRMATION

IF CONFIRMED, THIS ORDER WILL AUTHORISE THE NATIONAL TRANSPORT AUTHORITY TO ACQUIRE COMPULSORILY THE FOLLOWING LAND AS DESCRIBED IN PART I AND PART II OF THE SCHEDULE (SEE CORRESPONDING MAP ADJACENT) FOR THE PURPOSES OF CONSTRUCTION OF THE BALLYMUN/FINGLAS TO CITY CENTRE CORE BUS CORRIDOR SCHEME FOR THE PURPOSES OF FACILITATING PUBLIC TRANSPORT, AND TOGETHER WITH ALL ANCILLARY AND CONSEQUENTIAL WORKS ASSOCIATED THEREWITH.

A copy of the National Transport Authority Ballymun/Finglas to City Centre Core Bus Corridor Scheme Compulsory Purchase Order 2022 and the deposited maps may be inspected at the following locations on working days during the opening hours listed below from **Tuesday 20<sup>th</sup> September 2022 to Tuesday 15<sup>th</sup> November 2022**.

National Transport Authority
Dún Scéine
Harcourt Lane
Dublin 2, D02 WT20

Opening Hours Monday to Friday 9:15 to 16:00 An Bord Pleanála 64 Marlborough Street Dublin 1, D01 V902

Opening Hours Monday to Friday 9:15 to 17:30

A copy of this Order and the deposited maps are also available for inspection on the National Transport Authority website for the Ballymun/Finglas to City Centre Core Bus Corridor Scheme at: <a href="https://www.ballymunfinglasscheme.ie">www.ballymunfinglasscheme.ie</a>

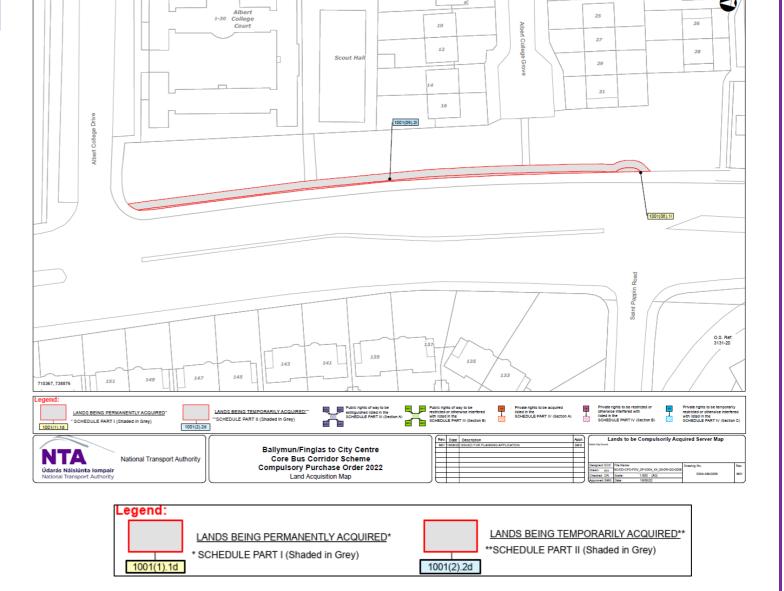
Any parties with an interest in these lands may make an objection which must state in writing the grounds of the objection in relation to the Order to An Bord Pleanála (Strategic Infrastructure Division), 64 Marlborough Street, Dublin 1, D01 V902, so as to reach the said board before 5.30pm on 15<sup>th</sup> November 2022.

Additional information in relation to the Ballymun/Finglas to City Centre Core Bus Corridor Scheme including a copy of the Environmental Impact Assessment Report (EIAR) and the Natura Impact Statement (NIS) are also available at the above location for inspection and/or purchase (in the case of the EIAR/NIS) and for inspection and downloading on the above mentioned website. Submissions may be made in writing to An Bord Pleanála in relation to (i) the likely effects on the environment of the proposed road development, (ii) the implications of the proposed road development for proper planning and sustainable development in the area in which it is proposed to situate the proposed road development and (iii) the likely significant effects of the proposed road development on European Sites between TUESDAY 20<sup>TH</sup> SEPTEMBER 2022 TO TUESDAY 15<sup>TH</sup> NOVEMBER 2022.

SIGNED: National Transport Authority

AIDAN GALLAGHER, Head of Bus Connects Dublin Infrastructure,

DATE OF ERECTION OF SITE NOTICE: 20th of September 2022



#### SCHEDULE PART I

Lands Being Permanently Acquired

Number on	Quantity	, Description, and situation of land	Owners or Reputed Owners	Lessees or Reputed Lessees	Occupiers
map	Quantity	, Description, and situation of land	Owners of Reputed Owners	Lessees of Reputed Lessees	Occupiers
deposited at					
NTA					
1001(08).1i	Area (Ha):	0.00608	Dublin City Council,	None	Owner(s)
	Area (m2):	60.8	Civic Offices,		
	Description:	Community	Wood Quay,		
	County:	Dublin	Dublin 8,		
	Address:	Grass verge adjacent to Albert College	D08 RF3F		
		Estate, Ballymun Road, Dublin 9			

#### SCHEDULE PART II

### Lands Being Temporarily Acquired

nd other than land consisting of a house or houses unfit for human habitation and not canable of being rendered fit for human habitation at

Number on	Quantity	, Description, and situation of land	Owners or Reputed Owners	Lessees or Reputed Lessees	Occupiers
map					
deposited at					
NTA					
1001(09).2i	Area (Ha):	0.02845	Dublin City Council,	None	Owner(s)
	Area (m2):	284.5	Civic Offices,		
	Description:	Community	Wood Quay,		
	County:	Dublin	Dublin 8,		
	Address:	Grass verge adjacent to Albert College	D08 RF3F		
		Estate, Ballymun Road, Dublin 9			







# NATIONAL TRANSPORT AUTHORITY BALLYMUN/FINGLAS TO CITY CENTRE CORE BUS CORRIDOR SCHEME COMPULSORY PURCHASE ORDER 2022 SITE NOTICE

NOTICE IS HEREBY GIVEN THAT THE NATIONAL TRANSPORT AUTHORITY HAS MADE:

# THE NATIONAL TRANSPORT AUTHORITY BALLYMUN/FINGLAS TO CITY CENTRE CORE BUS CORRIDOR SCHEME COMPULSORY PURCHASE ORDER 2022

WHICH IS BEING SUBMITTED TO AN BORD PLEANÁLA FOR CONFIRMATION

IF CONFIRMED, THIS ORDER WILL AUTHORISE THE NATIONAL TRANSPORT AUTHORITY TO ACQUIRE COMPULSORILY THE FOLLOWING LAND AS DESCRIBED IN PART I AND PART II OF THE SCHEDULE (SEE CORRESPONDING MAP ADJACENT) FOR THE PURPOSES OF CONSTRUCTION OF THE BALLYMUN/FINGLAS TO CITY CENTRE CORE BUS CORRIDOR SCHEME FOR THE PURPOSES OF FACILITATING PUBLIC TRANSPORT, AND TOGETHER WITH ALL ANCILLARY AND CONSEQUENTIAL WORKS ASSOCIATED THEREWITH.

A copy of the National Transport Authority Ballymun/Finglas to City Centre Core Bus Corridor Scheme Compulsory Purchase Order 2022 and the deposited maps may be inspected at the following locations on working days during the opening hours listed below from **Tuesday 20<sup>th</sup> September 2022 to Tuesday 15<sup>th</sup> November 2022**.

National Transport Authority
Dún Scéine
Harcourt Lane
Dublin 2, D02 WT20

Opening Hours Monday to Friday 9:15 to 16:00 An Bord Pleanála 64 Marlborough Street Dublin 1, D01 V902

Opening Hours Monday to Friday 9:15 to 17:30

A copy of this Order and the deposited maps are also available for inspection on the National Transport Authority website for the Ballymun/Finglas to City Centre Core Bus Corridor Scheme at: <a href="https://www.ballymunfinglasscheme.ie">www.ballymunfinglasscheme.ie</a>

Any parties with an interest in these lands may make an objection which must state in writing the grounds of the objection in relation to the Order to An Bord Pleanála (Strategic Infrastructure Division), 64 Marlborough Street, Dublin 1, D01 V902, so as to reach the said board before 5.30pm on 15<sup>th</sup> November 2022.

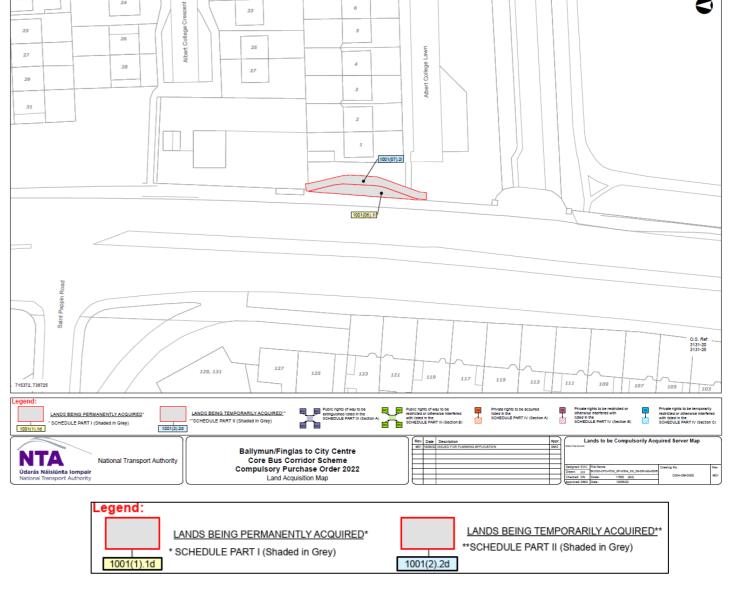
Additional information in relation to the Ballymun/Finglas to City Centre Core Bus Corridor Scheme including a copy of the Environmental Impact Assessment Report (EIAR) and the Natura Impact Statement (NIS) are also available at the above location for inspection and/or purchase (in the case of the EIAR/NIS) and for inspection and downloading on the above mentioned website. Submissions may be made in writing to An Bord Pleanála in relation to (i) the likely effects on the environment of the proposed road development, (ii) the implications of the proposed road development for proper planning and sustainable development in the area in which it is proposed to situate the proposed road development and (iii) the likely significant effects of the proposed road development on European Sites between TUESDAY 20<sup>TH</sup> SEPTEMBER 2022 TO TUESDAY 15<sup>TH</sup> NOVEMBER 2022.

SIGNED: National Transport Authority

AIDAN GALLAGHER, Head of Bus Connects Dublin Infrastructure,

ity

DATE OF ERECTION OF SITE NOTICE: 20th of September 2022



#### SCHEDULE PART I

### Lands Being Permanently Acquired

Land other than land consisting of a house or houses unfit for human habitation and not capable of being rendered fit for human habitation at reasonable expens Owners or Reputed Owners | Lessees or Reputed Lessees Quantity, Description, and situation of land map deposited a NTA 1001(06).1i Area (Ha): 0.0061 Dublin City Council. Owner(s) 61.7 Civic Offices, Area (m2): Description Wood Ouav Dublin 8. County: Dublin Address: Grass verge adjacent to Albert College D08 RF3F Estate, Ballymun Road, Dublin 9

### SCHEDULE PART II

## Lands Being Temporarily Acquired Land other than land consisting of a house or houses unfit for human habitation and not canable of being

Number on	Quantity, Description, and situation of land		Owners or Reputed Owners	Lessees or Reputed Lessees	Occupiers
map					
deposited at					
NTA					
1001(07).2i	Area (Ha):	0.00734	Dublin City Council,	None	Owner(s)
	Area (m2):	73.4	Civic Offices,		
	Description:	Community	Wood Quay,		
	County:	Dublin	Dublin 8,		
	Address:	Grass verge adjacent to Albert College	D08 RF3F		
		Estate, Ballymun Road, Dublin 9			









NOTICE IS HEREBY GIVEN THAT THE NATIONAL TRANSPORT AUTHORITY HAS MADE:

# THE NATIONAL TRANSPORT AUTHORITY BALLYMUN/FINGLAS TO CITY CENTRE CORE BUS CORRIDOR SCHEME COMPULSORY PURCHASE ORDER 2022

WHICH IS BEING SUBMITTED TO AN BORD PLEANÁLA FOR CONFIRMATION

IF CONFIRMED, THIS ORDER WILL AUTHORISE THE NATIONAL TRANSPORT AUTHORITY TO ACQUIRE COMPULSORILY THE FOLLOWING LAND AS DESCRIBED IN PART I AND PART II OF THE SCHEDULE (SEE CORRESPONDING MAP ADJACENT) FOR THE PURPOSES OF CONSTRUCTION OF THE BALLYMUN/FINGLAS TO CITY CENTRE CORE BUS CORRIDOR SCHEME FOR THE PURPOSES OF FACILITATING PUBLIC TRANSPORT, AND TOGETHER WITH ALL ANCILLARY AND CONSEQUENTIAL WORKS ASSOCIATED THEREWITH.

A copy of the National Transport Authority Ballymun/Finglas to City Centre Core Bus Corridor Scheme Compulsory Purchase Order 2022 and the deposited maps may be inspected at the following locations on working days during the opening hours listed below from **Tuesday 20<sup>th</sup> September 2022 to Tuesday 15<sup>th</sup> November 2022**.

National Transport Authority Dún Scéine Harcourt Lane Dublin 2, D02 WT20

Opening Hours Monday to Friday 9:15 to 16:00 An Bord Pleanála 64 Marlborough Street Dublin 1, D01 V902

Opening Hours Monday to Friday 9:15 to 17:30

A copy of this Order and the deposited maps are also available for inspection on the National Transport Authority website for the Ballymun/Finglas to City Centre Core Bus Corridor Scheme at: <a href="https://www.ballymunfinglasscheme.ie">www.ballymunfinglasscheme.ie</a>

Any parties with an interest in these lands may make an objection which must state in writing the grounds of the objection in relation to the Order to An Bord Pleanála (Strategic Infrastructure Division), 64 Marlborough Street, Dublin 1, D01 V902, so as to reach the said board before 5.30pm on 15<sup>th</sup> November 2022.

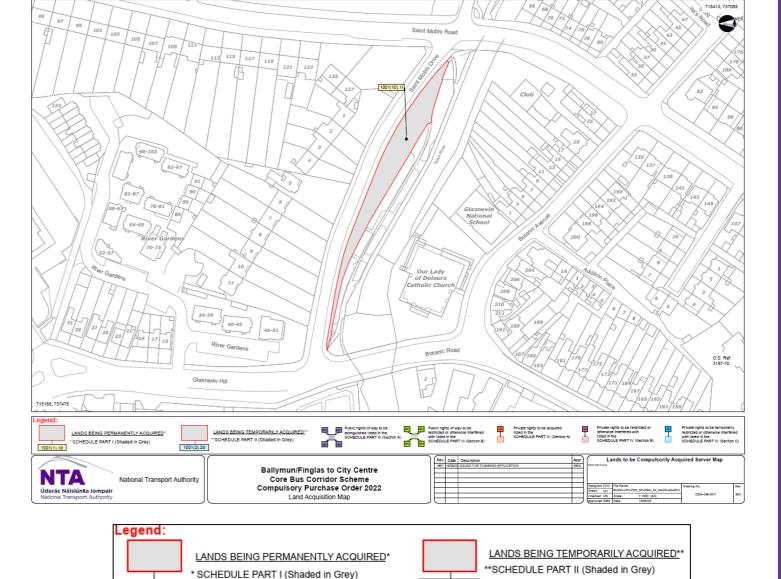
Additional information in relation to the Ballymun/Finglas to City Centre Core Bus Corridor Scheme including a copy of the Environmental Impact Assessment Report (EIAR) and the Natura Impact Statement (NIS) are also available at the above location for inspection and/or purchase (in the case of the EIAR/NIS) and for inspection and downloading on the above mentioned website. Submissions may be made in writing to An Bord Pleanála in relation to (i) the likely effects on the environment of the proposed road development, (ii) the implications of the proposed road development for proper planning and sustainable development in the area in which it is proposed to situate the proposed road development and (iii) the likely significant effects of the proposed road development on European Sites between TUESDAY 20<sup>TH</sup> SEPTEMBER 2022 TO TUESDAY 15<sup>TH</sup> NOVEMBER 2022.

SIGNED:

National Transport Authority

AIDAN GALLAGHER, Head of Bus Connects Dublin Infrastructure,

DATE OF ERECTION OF SITE NOTICE: 20th of September 2022



### SCHEDULE PART I

1001(2).2d

### Lands Being Permanently Acquired

4	Land other than land consisting of a house or houses unfit for human habitation and not capable of being rendered lit for human habitation at reasonable expense					
	Number on Quantity, Description, and situation of land		Owners or Reputed Owners	Lessees or Reputed Lessees	Occupiers	
	map					
	deposited at					
	NTA					
	1001(10).1i	Area (Ha):	0.12371	Dublin City Council,	None	Owner(s)
		Area (m2):	1237.1	Civic Offices,		
		Description:	Community	Wood Quay,		
		County:	Dublin	Dublin 8,		
		Address:	Green space at St. Mobhi Drive,	D08 RF3F		
			Glasnevin, Dublin 9			









NOTICE IS HEREBY GIVEN THAT THE NATIONAL TRANSPORT AUTHORITY HAS MADE:

# THE NATIONAL TRANSPORT AUTHORITY BALLYMUN/FINGLAS TO CITY CENTRE CORE BUS CORRIDOR SCHEME COMPULSORY PURCHASE ORDER 2022

WHICH IS BEING SUBMITTED TO AN BORD PLEANÁLA FOR CONFIRMATION

IF CONFIRMED, THIS ORDER WILL AUTHORISE THE NATIONAL TRANSPORT AUTHORITY TO ACQUIRE COMPULSORILY THE FOLLOWING LAND AS DESCRIBED IN PART I AND PART II OF THE SCHEDULE (SEE CORRESPONDING MAP ADJACENT) FOR THE PURPOSES OF CONSTRUCTION OF THE BALLYMUN/FINGLAS TO CITY CENTRE CORE BUS CORRIDOR SCHEME FOR THE PURPOSES OF FACILITATING PUBLIC TRANSPORT, AND TOGETHER WITH ALL ANCILLARY AND CONSEQUENTIAL WORKS ASSOCIATED THEREWITH.

A copy of the National Transport Authority Ballymun/Finglas to City Centre Core Bus Corridor Scheme Compulsory Purchase Order 2022 and the deposited maps may be inspected at the following locations on working days during the opening hours listed below from **Tuesday 20<sup>th</sup> September 2022 to Tuesday 15<sup>th</sup> November 2022**.

National Transport Authority Dún Scéine Harcourt Lane Dublin 2, D02 WT20

Opening Hours Monday to Friday 9:15 to 16:00 An Bord Pleanála 64 Marlborough Street Dublin 1, D01 V902

Opening Hours Monday to Friday 9:15 to 17:30

A copy of this Order and the deposited maps are also available for inspection on the National Transport Authority website for the Ballymun/Finglas to City Centre Core Bus Corridor Scheme at: <a href="https://www.ballymunfinglasscheme.ie">www.ballymunfinglasscheme.ie</a>

Any parties with an interest in these lands may make an objection which must state in writing the grounds of the objection in relation to the Order to An Bord Pleanála (Strategic Infrastructure Division), 64 Marlborough Street, Dublin 1, D01 V902, so as to reach the said board before 5.30pm on 15<sup>th</sup> November 2022.

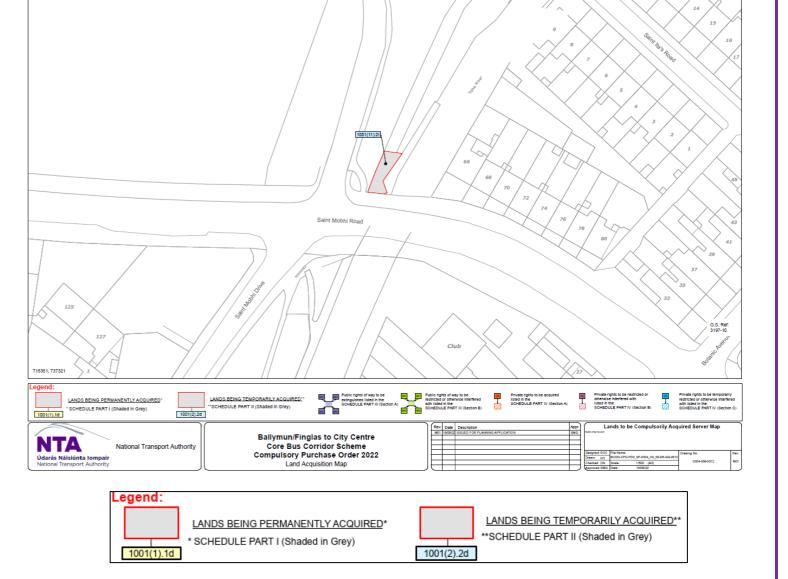
Additional information in relation to the Ballymun/Finglas to City Centre Core Bus Corridor Scheme including a copy of the Environmental Impact Assessment Report (EIAR) and the Natura Impact Statement (NIS) are also available at the above location for inspection and/or purchase (in the case of the EIAR/NIS) and for inspection and downloading on the above mentioned website. Submissions may be made in writing to An Bord Pleanála in relation to (i) the likely effects on the environment of the proposed road development, (ii) the implications of the proposed road development for proper planning and sustainable development in the area in which it is proposed to situate the proposed road development and (iii) the likely significant effects of the proposed road development on European Sites between TUESDAY 20<sup>TH</sup> SEPTEMBER 2022 TO TUESDAY 15<sup>TH</sup> NOVEMBER 2022.

SIGNED:

National Transport Authority

AIDAN GALLAGHER, Head of Bus Connects Dublin Infrastructure,

DATE OF ERECTION OF SITE NOTICE: 20th of September 2022



## SCHEDULE PART II

#### Lands Being Temporarily Acquired

Land other than land consisting of a house or houses unfit for human habitation and not capable of being rendered fit for human habitation at reasonable expen deposited at NTA 1001(11).2i Area (Ha): 0.00470 Dublin City Council Owner(s) 47.0 Civic Offices. Area (m2): Description Wood Quay, Communi County: Dublin 8. Plot of ground at entrance to Griffith Address: D08 RF3F Park along Mobhi Road, Dublin 9









NOTICE IS HEREBY GIVEN THAT THE NATIONAL TRANSPORT AUTHORITY HAS MADE:

# THE NATIONAL TRANSPORT AUTHORITY BALLYMUN/FINGLAS TO CITY CENTRE CORE BUS CORRIDOR SCHEME COMPULSORY PURCHASE ORDER 2022

WHICH IS BEING SUBMITTED TO AN BORD PLEANÁLA FOR CONFIRMATION

IF CONFIRMED, THIS ORDER WILL AUTHORISE THE NATIONAL TRANSPORT AUTHORITY TO ACQUIRE COMPULSORILY THE FOLLOWING LAND AS DESCRIBED IN PART I AND PART II OF THE SCHEDULE (SEE CORRESPONDING MAP ADJACENT) FOR THE PURPOSES OF CONSTRUCTION OF THE BALLYMUN/FINGLAS TO CITY CENTRE CORE BUS CORRIDOR SCHEME FOR THE PURPOSES OF FACILITATING PUBLIC TRANSPORT, AND TOGETHER WITH ALL ANCILLARY AND CONSEQUENTIAL WORKS ASSOCIATED THEREWITH.

A copy of the National Transport Authority Ballymun/Finglas to City Centre Core Bus Corridor Scheme Compulsory Purchase Order 2022 and the deposited maps may be inspected at the following locations on working days during the opening hours listed below from **Tuesday 20<sup>th</sup> September 2022 to Tuesday 15<sup>th</sup> November 2022**.

National Transport Authority Dún Scéine Harcourt Lane Dublin 2, D02 WT20

Opening Hours Monday to Friday 9:15 to 16:00 An Bord Pleanála 64 Marlborough Street Dublin 1, D01 V902

Opening Hours Monday to Friday 9:15 to 17:30

A copy of this Order and the deposited maps are also available for inspection on the National Transport Authority website for the Ballymun/Finglas to City Centre Core Bus Corridor Scheme at: <a href="https://www.ballymunfinglasscheme.ie">www.ballymunfinglasscheme.ie</a>

Any parties with an interest in these lands may make an objection which must state in writing the grounds of the objection in relation to the Order to An Bord Pleanála (Strategic Infrastructure Division), 64 Marlborough Street, Dublin 1, D01 V902, so as to reach the said board before 5.30pm on 15<sup>th</sup> November 2022.

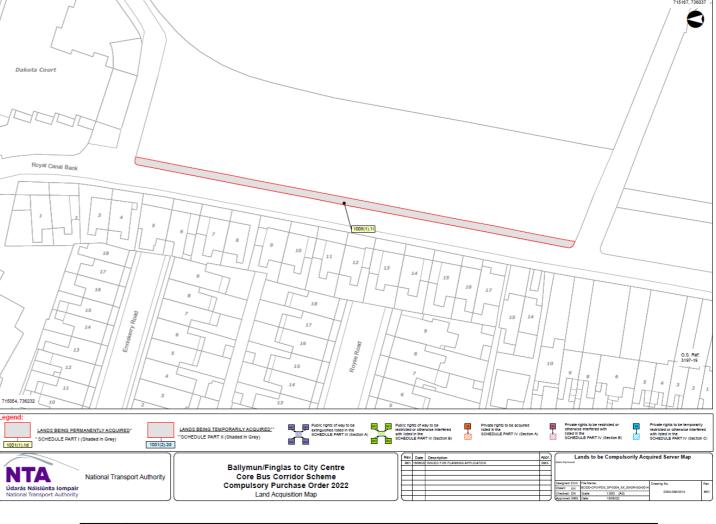
Additional information in relation to the Ballymun/Finglas to City Centre Core Bus Corridor Scheme including a copy of the Environmental Impact Assessment Report (EIAR) and the Natura Impact Statement (NIS) are also available at the above location for inspection and/or purchase (in the case of the EIAR/NIS) and for inspection and downloading on the above mentioned website. Submissions may be made in writing to An Bord Pleanála in relation to (i) the likely effects on the environment of the proposed road development, (ii) the implications of the proposed road development for proper planning and sustainable development in the area in which it is proposed to situate the proposed road development and (iii) the likely significant effects of the proposed road development on European Sites between TUESDAY 20<sup>TH</sup> SEPTEMBER 2022 TO TUESDAY 15<sup>TH</sup> NOVEMBER 2022.


SIGNED:

National Transport Authority

AIDAN GALLAGHER, Head of Bus Connects Dublin Infrastructure,

DATE OF ERECTION OF SITE NOTICE: 20th of September 2022





#### SCHEDULE PART I

### Lands Being Permanently Acquired

Land other than land consisting of a house or houses unfit for human habitation and not capable of being rendered fit for human habitation at reasonable expense Quantity, Description, and situation of land Owners or Reputed Owners | Lessees or Reputed Lessee deposited at NTA 0.02434 1008(1).1i Area (Ha) Dublin City Council Córas Iompair Éireann 243.4 Area (m2): Civic Offices Heuston Station Description Community Wood Quay, Saint John's Road West. Dublin 8, Dublin 8 Address: D08 RF3F D08 E2CV Grass verge at Royal Canal Bank

Phibsborough, Dublin 7









NOTICE IS HEREBY GIVEN THAT THE NATIONAL TRANSPORT AUTHORITY HAS MADE:

## THE NATIONAL TRANSPORT AUTHORITY BALLYMUN/FINGLAS TO CITY CENTRE CORE **BUS CORRIDOR SCHEME COMPULSORY PURCHASE ORDER 2022**

WHICH IS BEING SUBMITTED TO AN BORD PLEANÁLA FOR CONFIRMATION

IF CONFIRMED, THIS ORDER WILL AUTHORISE THE NATIONAL TRANSPORT AUTHORITY TO ACOUIRE COMPULSORILY THE FOLLOWING LAND AS DESCRIBED IN PART I AND PART II OF THE SCHEDULE (SEE CORRESPONDING MAP ADJACENT) FOR THE PURPOSES OF CONSTRUCTION OF THE BALLYMUN/FINGLAS TO CITY CENTRE CORE BUS CORRIDOR SCHEME FOR THE PURPOSES OF FACILITATING PUBLIC TRANSPORT, AND TOGETHER WITH ALL ANCILLARY AND CONSEQUENTIAL WORKS ASSOCIATED THEREWITH.

A copy of the National Transport Authority Ballymun/Finglas to City Centre Core Bus Corridor Scheme Compulsory Purchase Order 2022 and the deposited maps may be inspected at the following locations on working days during the opening hours listed below from Tuesday 20th September 2022 to Tuesday 15th November 2022.

> **National Transport Authority** Dún Scéine **Harcourt Lane** Dublin 2, D02 WT20

**Opening Hours** Monday to Friday 9:15 to 16:00

An Bord Pleanála 64 Marlborough Street **Dublin 1, D01 V902** 

**Opening Hours** Monday to Friday 9:15 to 17:30

A copy of this Order and the deposited maps are also available for inspection on the National Transport Authority website for the Ballymun/Finglas to City Centre Core Bus Corridor Scheme at: www.ballymunfinglasscheme.ie

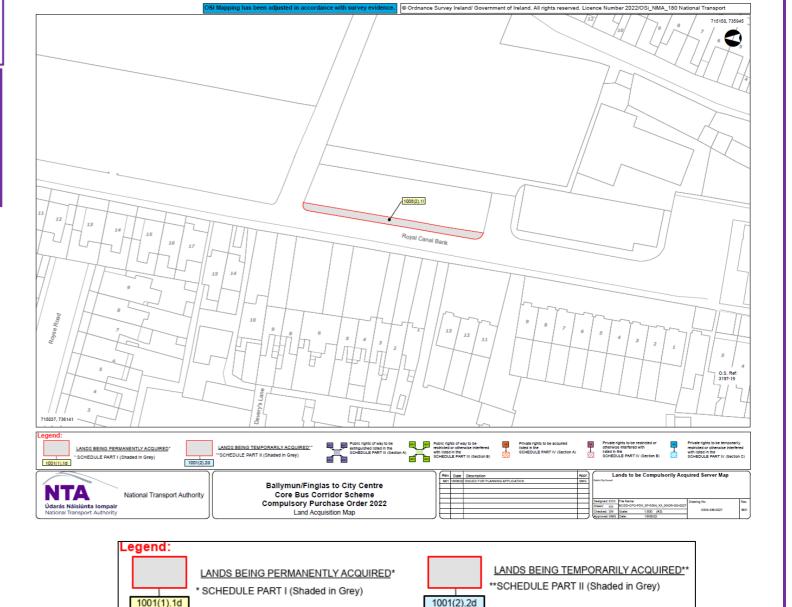
Any parties with an interest in these lands may make an objection which must state in writing the grounds of the objection in relation to the Order to An Bord Pleanála (Strategic Infrastructure Division), 64 Marlborough Street, Dublin 1, D01 V902, so as to reach the said board before 5.30pm on 15<sup>th</sup> November 2022.

Additional information in relation to the Ballymun/Finglas to City Centre Core Bus Corridor Scheme including a copy of the Environmental Impact Assessment Report (EIAR) and the Natura Impact Statement (NIS) are also available at the above location for inspection and/or purchase (in the case of the EIAR/NIS) and for inspection and downloading on the above mentioned website. Submissions may be made in writing to An Bord Pleanála in relation to (i) the likely effects on the environment of the proposed road development, (ii) the implications of the proposed road development for proper planning and sustainable development in the area in which it is proposed to situate the proposed road development and (iii) the likely significant effects of the proposed road development on European Sites between TUESDAY 20<sup>TH</sup> SEPTEMBER 2022 TO TUESDAY 15<sup>TH</sup> NOVEMBER 2022.

**SIGNED:** National Transport Authority

AIDAN GALLAGHER, Head of Bus Connects Dublin Infrastructure,

DATE OF ERECTION OF SITE NOTICE: 20th of September 2022



### SCHEDULE PART I

1001(1).1d

#### Lands Being Permanently Acquired

nd other than land consisting of a house or houses unfit for human habitation and not capable of being rendered fit for human habitation at reasonable

Number on	Quantity	, Description, and situation of land	Owners or Reputed Owners	Lessees or Reputed Lessees	Occupiers
map deposited at NTA					
1008(2).1i	Area (Ha): Area (m2): Description: County: Address:	0.00989 98.9 Community Dublin Grass verge at Royal Canal Bank, Phibsborough, Dublin 7	Dublin City Council, Civic Offices, Wood Quay, Dublin 8, D08 RF3F	None	Córas Iompair Éireann, Heuston Station, Saint John's Road West, Dublin 8, D08 E2CV









NOTICE IS HEREBY GIVEN THAT THE NATIONAL TRANSPORT AUTHORITY HAS MADE:

# THE NATIONAL TRANSPORT AUTHORITY BALLYMUN/FINGLAS TO CITY CENTRE CORE BUS CORRIDOR SCHEME COMPULSORY PURCHASE ORDER 2022

WHICH IS BEING SUBMITTED TO AN BORD PLEANÁLA FOR CONFIRMATION

IF CONFIRMED, THIS ORDER WILL AUTHORISE THE NATIONAL TRANSPORT AUTHORITY TO ACQUIRE COMPULSORILY THE FOLLOWING LAND AS DESCRIBED IN PART I AND PART II OF THE SCHEDULE (SEE CORRESPONDING MAP ADJACENT) FOR THE PURPOSES OF CONSTRUCTION OF THE BALLYMUN/FINGLAS TO CITY CENTRE CORE BUS CORRIDOR SCHEME FOR THE PURPOSES OF FACILITATING PUBLIC TRANSPORT, AND TOGETHER WITH ALL ANCILLARY AND CONSEQUENTIAL WORKS ASSOCIATED THEREWITH.

A copy of the National Transport Authority Ballymun/Finglas to City Centre Core Bus Corridor Scheme Compulsory Purchase Order 2022 and the deposited maps may be inspected at the following locations on working days during the opening hours listed below from **Tuesday 20<sup>th</sup> September 2022 to Tuesday 15<sup>th</sup> November 2022**.

National Transport Authority
Dún Scéine
Harcourt Lane
Dublin 2, D02 WT20

Opening Hours Monday to Friday 9:15 to 16:00 An Bord Pleanála 64 Marlborough Street Dublin 1, D01 V902

Opening Hours Monday to Friday 9:15 to 17:30

A copy of this Order and the deposited maps are also available for inspection on the National Transport Authority website for the Ballymun/Finglas to City Centre Core Bus Corridor Scheme at: <a href="https://www.ballymunfinglasscheme.ie">www.ballymunfinglasscheme.ie</a>

Any parties with an interest in these lands may make an objection which must state in writing the grounds of the objection in relation to the Order to An Bord Pleanála (Strategic Infrastructure Division), 64 Marlborough Street, Dublin 1, D01 V902, so as to reach the said board before 5.30pm on 15<sup>th</sup> November 2022.

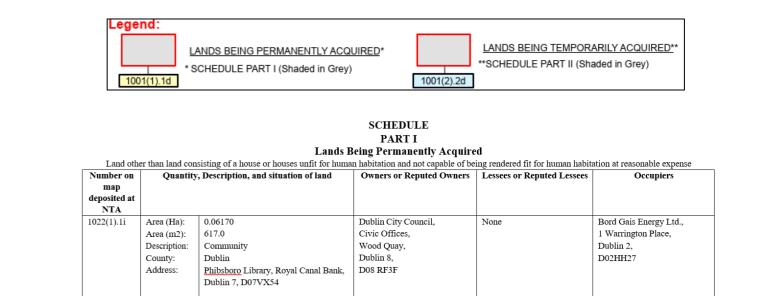
Additional information in relation to the Ballymun/Finglas to City Centre Core Bus Corridor Scheme including a copy of the Environmental Impact Assessment Report (EIAR) and the Natura Impact Statement (NIS) are also available at the above location for inspection and/or purchase (in the case of the EIAR/NIS) and for inspection and downloading on the above mentioned website. Submissions may be made in writing to An Bord Pleanála in relation to (i) the likely effects on the environment of the proposed road development, (ii) the implications of the proposed road development for proper planning and sustainable development in the area in which it is proposed to situate the proposed road development and (iii) the likely significant effects of the proposed road development on European Sites between TUESDAY 20<sup>TH</sup> SEPTEMBER 2022 TO TUESDAY 15<sup>TH</sup> NOVEMBER 2022.

SIGNED:

National Transport Authority

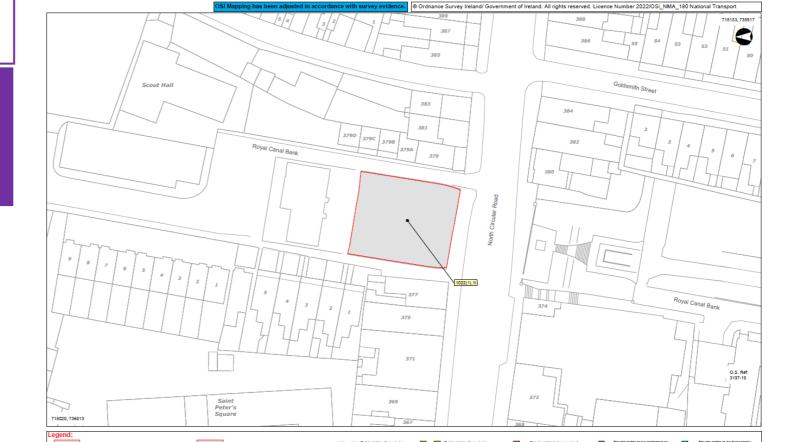
AIDAN GALLAGHER, Head of Bus Connects Dublin Infrastructure,

DATE OF ERECTION OF SITE NOTICE: 20th of September 2022



Core Bus Corridor Scheme

Compulsory Purchase Order 2022









Project Ireland 2040

## NATIONAL TRANSPORT AUTHORITY **BALLYMUN/FINGLAS TO CITY CENTRE** CORE BUS CORRIDOR SCHEME **COMPULSORY PURCHASE ORDER 2022** SITE NOTICE

NOTICE IS HEREBY GIVEN THAT THE NATIONAL TRANSPORT AUTHORITY HAS MADE:

## THE NATIONAL TRANSPORT AUTHORITY BALLYMUN/FINGLAS TO CITY CENTRE CORE **BUS CORRIDOR SCHEME COMPULSORY PURCHASE ORDER 2022**

WHICH IS BEING SUBMITTED TO AN BORD PLEANÁLA FOR CONFIRMATION

IF CONFIRMED, THIS ORDER WILL AUTHORISE THE NATIONAL TRANSPORT AUTHORITY TO ACOUIRE COMPULSORILY THE FOLLOWING LAND AS DESCRIBED IN PART I AND PART II OF THE SCHEDULE (SEE CORRESPONDING MAP ADJACENT) FOR THE PURPOSES OF CONSTRUCTION OF THE BALLYMUN/FINGLAS TO CITY CENTRE CORE BUS CORRIDOR SCHEME FOR THE PURPOSES OF FACILITATING PUBLIC TRANSPORT, AND TOGETHER WITH ALL ANCILLARY AND CONSEQUENTIAL WORKS ASSOCIATED THEREWITH.

A copy of the National Transport Authority Ballymun/Finglas to City Centre Core Bus Corridor Scheme Compulsory Purchase Order 2022 and the deposited maps may be inspected at the following locations on working days during the opening hours listed below from Tuesday 20th September 2022 to Tuesday 15th November 2022.

> **National Transport Authority** Dún Scéine **Harcourt Lane** Dublin 2, D02 WT20

**Opening Hours** Monday to Friday 9:15 to 16:00

An Bord Pleanála 64 Marlborough Street **Dublin 1, D01 V902** 

**Opening Hours** Monday to Friday 9:15 to 17:30

A copy of this Order and the deposited maps are also available for inspection on the National Transport Authority website for the Ballymun/Finglas to City Centre Core Bus Corridor Scheme at: www.ballymunfinglasscheme.ie

Any parties with an interest in these lands may make an objection which must state in writing the grounds of the objection in relation to the Order to An Bord Pleanála (Strategic Infrastructure Division), 64 Marlborough Street, Dublin 1, D01 V902, so as to reach the said board before 5.30pm on 15<sup>th</sup> November 2022.

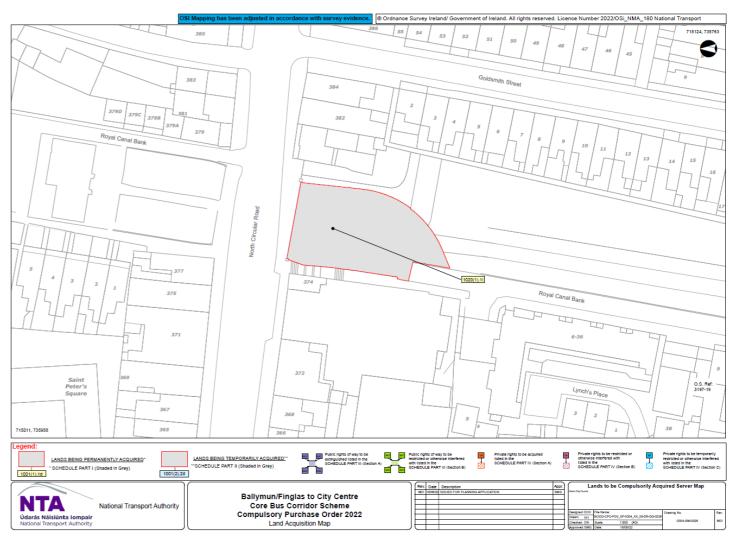
Additional information in relation to the Ballymun/Finglas to City Centre Core Bus Corridor Scheme including a copy of the Environmental Impact Assessment Report (EIAR) and the Natura Impact Statement (NIS) are also available at the above location for inspection and/or purchase (in the case of the EIAR/NIS) and for inspection and downloading on the above mentioned website. Submissions may be made in writing to An Bord Pleanála in relation to (i) the likely effects on the environment of the proposed road development, (ii) the implications of the proposed road development for proper planning and sustainable development in the area in which it is proposed to situate the proposed road development and (iii) the likely significant effects of the proposed road development on European Sites between TUESDAY 20<sup>TH</sup> SEPTEMBER 2022 TO TUESDAY 15<sup>TH</sup> NOVEMBER 2022.

**SIGNED:** National Transport Authority

AIDAN GALLAGHER, Head of Bus Connects Dublin Infrastructure,

DATE OF ERECTION OF SITE NOTICE: 20th of September 2022





#### egend: LANDS BEING TEMPORARILY ACQUIRED\*\* LANDS BEING PERMANENTLY ACQUIRED \*SCHEDULE PART II (Shaded in Grey) SCHEDULE PART I (Shaded in Grey) 1001(2).2d 1001(1).1d

# SCHEDULE









NOTICE IS HEREBY GIVEN THAT THE NATIONAL TRANSPORT AUTHORITY HAS MADE:

# THE NATIONAL TRANSPORT AUTHORITY BALLYMUN/FINGLAS TO CITY CENTRE CORE BUS CORRIDOR SCHEME COMPULSORY PURCHASE ORDER 2022

WHICH IS BEING SUBMITTED TO AN BORD PLEANÁLA FOR CONFIRMATION

IF CONFIRMED, THIS ORDER WILL AUTHORISE THE NATIONAL TRANSPORT AUTHORITY TO ACQUIRE COMPULSORILY THE FOLLOWING LAND AS DESCRIBED IN PART I AND PART II OF THE SCHEDULE (SEE CORRESPONDING MAP ADJACENT) FOR THE PURPOSES OF CONSTRUCTION OF THE BALLYMUN/FINGLAS TO CITY CENTRE CORE BUS CORRIDOR SCHEME FOR THE PURPOSES OF FACILITATING PUBLIC TRANSPORT, AND TOGETHER WITH ALL ANCILLARY AND CONSEQUENTIAL WORKS ASSOCIATED THEREWITH.

A copy of the National Transport Authority Ballymun/Finglas to City Centre Core Bus Corridor Scheme Compulsory Purchase Order 2022 and the deposited maps may be inspected at the following locations on working days during the opening hours listed below from **Tuesday 20<sup>th</sup> September 2022 to Tuesday 15<sup>th</sup> November 2022**.

National Transport Authority Dún Scéine Harcourt Lane Dublin 2, D02 WT20

Opening Hours Monday to Friday 9:15 to 16:00 An Bord Pleanála 64 Marlborough Street Dublin 1, D01 V902

Opening Hours Monday to Friday 9:15 to 17:30

A copy of this Order and the deposited maps are also available for inspection on the National Transport Authority website for the Ballymun/Finglas to City Centre Core Bus Corridor Scheme at: <a href="https://www.ballymunfinglasscheme.ie">www.ballymunfinglasscheme.ie</a>

Any parties with an interest in these lands may make an objection which must state in writing the grounds of the objection in relation to the Order to An Bord Pleanála (Strategic Infrastructure Division), 64 Marlborough Street, Dublin 1, D01 V902, so as to reach the said board before 5.30pm on 15<sup>th</sup> November 2022.

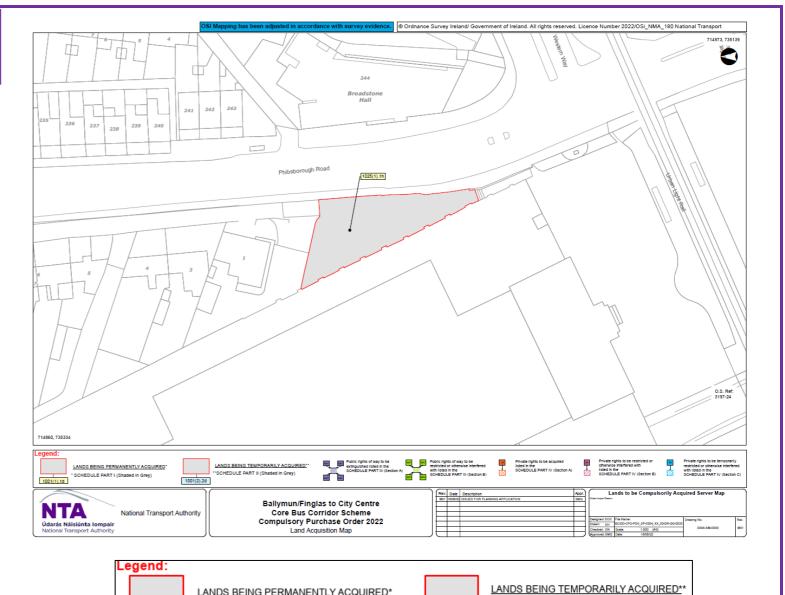
Additional information in relation to the Ballymun/Finglas to City Centre Core Bus Corridor Scheme including a copy of the Environmental Impact Assessment Report (EIAR) and the Natura Impact Statement (NIS) are also available at the above location for inspection and/or purchase (in the case of the EIAR/NIS) and for inspection and downloading on the above mentioned website. Submissions may be made in writing to An Bord Pleanála in relation to (i) the likely effects on the environment of the proposed road development, (ii) the implications of the proposed road development for proper planning and sustainable development in the area in which it is proposed to situate the proposed road development and (iii) the likely significant effects of the proposed road development on European Sites between TUESDAY 20<sup>TH</sup> SEPTEMBER 2022 TO TUESDAY 15<sup>TH</sup> NOVEMBER 2022.

SIGNED:

National Transport Authority

AIDAN GALLAGHER, Head of Bus Connects Dublin Infrastructure,

DATE OF ERECTION OF SITE NOTICE: 20th of September 2022



# \*\*SCHEDULE PART II (Shaded in Grey) 1001(2).2d \*\*SCHEDULE PART II (Shaded in Grey)

# SCHEDULE PART I Lands Being Permanently Acquired

Land other than land consisting of a house or houses unfit for human habitation and not capable of being rendered fit for human habitation at reasonable expens

1001(1).1d

Number on	Number on Quantity, Description, and situation of land O		Owners or Reputed Owners	Lessees or Reputed Lessees	Occupiers
map					
deposited at					
NTA					
1025(1).1h	Area (Ha):	0.05988	Córas Iompair Éireann,	None	Dublin City Council,
	Area (m2):	598.8	Heuston Station,		Civic Offices,
	Description:	Zoned	Saint John's Road West,		Wood Quay,
	County:	Dublin	Dublin 8,		Dublin 8,
	Address:	Triangular piece of ground adjacent to	D08 E2CV		D08 RF3F
		Broadstone Depot, Phibsborough Road,			
		Dublin 7			









NOTICE IS HEREBY GIVEN THAT THE NATIONAL TRANSPORT AUTHORITY HAS MADE:

# THE NATIONAL TRANSPORT AUTHORITY BALLYMUN/FINGLAS TO CITY CENTRE CORE BUS CORRIDOR SCHEME COMPULSORY PURCHASE ORDER 2022

WHICH IS BEING SUBMITTED TO AN BORD PLEANÁLA FOR CONFIRMATION

IF CONFIRMED, THIS ORDER WILL AUTHORISE THE NATIONAL TRANSPORT AUTHORITY TO ACQUIRE COMPULSORILY THE FOLLOWING LAND AS DESCRIBED IN PART I AND PART II OF THE SCHEDULE (SEE CORRESPONDING MAP ADJACENT) FOR THE PURPOSES OF CONSTRUCTION OF THE BALLYMUN/FINGLAS TO CITY CENTRE CORE BUS CORRIDOR SCHEME FOR THE PURPOSES OF FACILITATING PUBLIC TRANSPORT, AND TOGETHER WITH ALL ANCILLARY AND CONSEQUENTIAL WORKS ASSOCIATED THEREWITH.

A copy of the National Transport Authority Ballymun/Finglas to City Centre Core Bus Corridor Scheme Compulsory Purchase Order 2022 and the deposited maps may be inspected at the following locations on working days during the opening hours listed below from **Tuesday 20<sup>th</sup> September 2022 to Tuesday 15<sup>th</sup> November 2022**.

National Transport Authority Dún Scéine Harcourt Lane Dublin 2, D02 WT20

Opening Hours Monday to Friday 9:15 to 16:00 An Bord Pleanála 64 Marlborough Street Dublin 1, D01 V902

Opening Hours Monday to Friday 9:15 to 17:30

A copy of this Order and the deposited maps are also available for inspection on the National Transport Authority website for the Ballymun/Finglas to City Centre Core Bus Corridor Scheme at: <a href="https://www.ballymunfinglasscheme.ie">www.ballymunfinglasscheme.ie</a>

Any parties with an interest in these lands may make an objection which must state in writing the grounds of the objection in relation to the Order to An Bord Pleanála (Strategic Infrastructure Division), 64 Marlborough Street, Dublin 1, D01 V902, so as to reach the said board before 5.30pm on 15<sup>th</sup> November 2022.

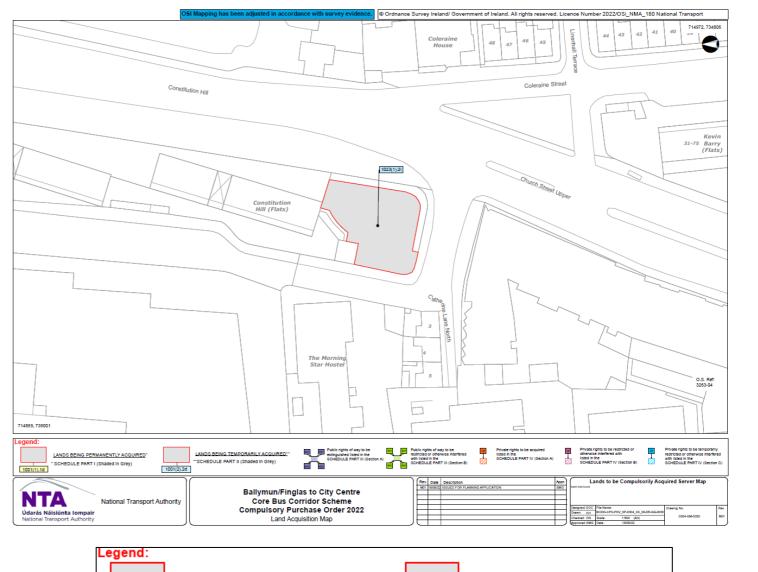
Additional information in relation to the Ballymun/Finglas to City Centre Core Bus Corridor Scheme including a copy of the Environmental Impact Assessment Report (EIAR) and the Natura Impact Statement (NIS) are also available at the above location for inspection and/or purchase (in the case of the EIAR/NIS) and for inspection and downloading on the above mentioned website. Submissions may be made in writing to An Bord Pleanála in relation to (i) the likely effects on the environment of the proposed road development, (ii) the implications of the proposed road development for proper planning and sustainable development in the area in which it is proposed to situate the proposed road development and (iii) the likely significant effects of the proposed road development on European Sites between TUESDAY 20<sup>TH</sup> SEPTEMBER 2022 TO TUESDAY 15<sup>TH</sup> NOVEMBER 2022.

SIGNED:

National Transport Authority

AIDAN GALLAGHER, Head of Bus Connects Dublin Infrastructure,

DATE OF ERECTION OF SITE NOTICE: 20th of September 2022



# \* \*SCHEDULE PART I (Shaded in Grey) \*\*SCHEDULE PART I (Shaded in Grey) \*\*SCHEDULE PART II (Shaded in Grey)

# SCHEDULE PART II Lands Being Temporarily Acquired

Land other than land consisting of a house or houses unfit for human habitation and not cauable of being rendered fit for human habitation at reasonable expense

Number on	Quantity	, Description, and situation of land	Owners or Reputed Owners	Lessees or Reputed Lessees	Occupiers
map					
deposited at					
NTA					
1023(1).2i	Area (Ha):	0.04729	Dublin City Council,	None	Electricity Supply Board,
	Area (m2):	472.9	Civic Offices,		Two Gateway,
	Description:	Community	Wood Quay,		East Wall Road,
	County:	Dublin	Dublin 8,		Dublin 3,
	Address:	Plot at Constitution Hill &	D08 RF3F		D03 A995
		Catherine's Lane North Junction,			
		Dublin 7			







# NATIONAL TRANSPORT AUTHORITY BALLYMUN/FINGLAS TO CITY CENTRE CORE BUS CORRIDOR SCHEME COMPULSORY PURCHASE ORDER 2022 SITE NOTICE

NOTICE IS HEREBY GIVEN THAT THE NATIONAL TRANSPORT AUTHORITY HAS MADE:

# THE NATIONAL TRANSPORT AUTHORITY BALLYMUN/FINGLAS TO CITY CENTRE CORE BUS CORRIDOR SCHEME COMPULSORY PURCHASE ORDER 2022

WHICH IS BEING SUBMITTED TO AN BORD PLEANÁLA FOR CONFIRMATION

IF CONFIRMED, THIS ORDER WILL AUTHORISE THE NATIONAL TRANSPORT AUTHORITY TO ACQUIRE COMPULSORILY THE FOLLOWING LAND AS DESCRIBED IN PART I AND PART II OF THE SCHEDULE (SEE CORRESPONDING MAP ADJACENT) FOR THE PURPOSES OF CONSTRUCTION OF THE BALLYMUN/FINGLAS TO CITY CENTRE CORE BUS CORRIDOR SCHEME FOR THE PURPOSES OF FACILITATING PUBLIC TRANSPORT, AND TOGETHER WITH ALL ANCILLARY AND CONSEQUENTIAL WORKS ASSOCIATED THEREWITH.

A copy of the National Transport Authority Ballymun/Finglas to City Centre Core Bus Corridor Scheme Compulsory Purchase Order 2022 and the deposited maps may be inspected at the following locationson working days during the opening hours listed below from **Tuesday 20<sup>th</sup> September 2022 to Tuesday 15<sup>th</sup> November 2022**.

National Transport Authority Dún Scéine Harcourt Lane Dublin 2, D02 WT20

Opening Hours Monday to Friday 9:15 to 16:00 An Bord Pleanála 64 Marlborough Street Dublin 1, D01 V902

Opening Hours Monday to Friday 9:15 to 17:30

A copy of this Order and the deposited maps are also available for inspection on the National Transport Authority website for the Ballymun/Finglas to City Centre Core Bus Corridor Scheme at: <a href="https://www.ballymunfinglasscheme.ie">www.ballymunfinglasscheme.ie</a>

Any parties with an interest in these lands may make an objection which must state in writing the grounds of the objection in relation to the Order to An Bord Pleanála (Strategic Infrastructure Division), 64 Marlborough Street, Dublin 1, D01 V902, so as to reach the said board before 5.30pm on 15<sup>th</sup> November 2022.

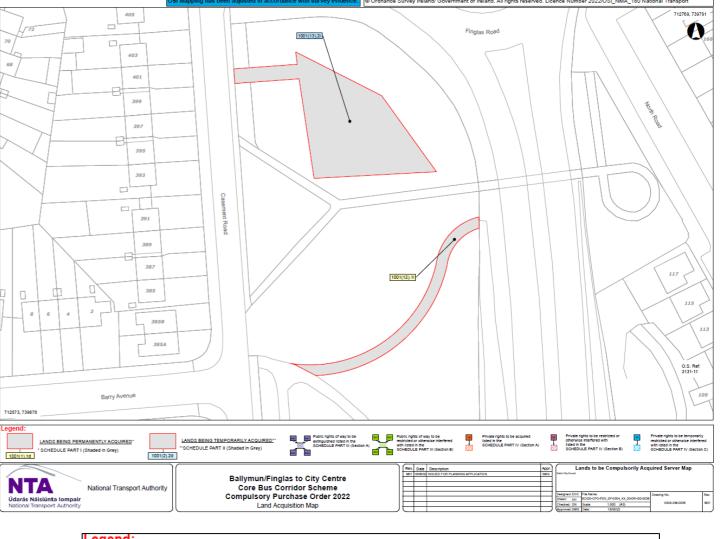
Additional information in relation to the Ballymun/Finglas to City Centre Core Bus Corridor Scheme including a copy of the Environmental Impact Assessment Report (EIAR) and the Natura Impact Statement (NIS) are also available at the above location for inspection and/or purchase (in the case of the EIAR/NIS) and for inspection and downloading on the above mentioned website. Submissions may be made in writing to An Bord Pleanála in relation to (i) the likely effects on the environment of the proposed road development, (ii) the implications of the proposed road development for proper planning and sustainable development in the area in which it is proposed to situate the proposed road development and (iii) the likely significant effects of the proposed road development on European Sites between TUESDAY 20<sup>TH</sup> SEPTEMBER 2022 TO TUESDAY 15<sup>TH</sup> NOVEMBER 2022.

SIGNED:

National Transport Authority

AIDAN GALLAGHER, Head of Bus Connects Dublin Infrastructure,

DATE OF ERECTION OF SITE NOTICE: 20th of September 2022





## SCHEDULE PART II

### Lands Being Temporarily Acquired

Land other than land consisting of a house or houses unfit for human habitation and not canable of being rendered fit for human habitation at reasonable exper

Number on	Quantity	, Description, and situation of land	Owners or Reputed Owners	Lessees or Reputed Lessees	Occupiers
map					
deposited at					
NTA					
1001(13).2i	Area (Ha):	0.08107	Dublin City Council,	None	Owner(s)
	Area (m2):	810.7	Civic Offices,		
	Description:	Community	Wood Quay,		
	County:	Dublin	Dublin 8,		
	Address:	Mellowes Park, Finglas Road, Finglas,	D08 RF3F		
		Dublin 11			







## NATIONAL TRANSPORT AUTHORITY **BALLYMUN/FINGLAS TO CITY CENTRE** CORE BUS CORRIDOR SCHEME **COMPULSORY PURCHASE ORDER 2022** SITE NOTICE

NOTICE IS HEREBY GIVEN THAT THE NATIONAL TRANSPORT AUTHORITY HAS MADE:

## THE NATIONAL TRANSPORT AUTHORITY BALLYMUN/FINGLAS TO CITY CENTRE CORE **BUS CORRIDOR SCHEME COMPULSORY PURCHASE ORDER 2022**

WHICH IS BEING SUBMITTED TO AN BORD PLEANÁLA FOR CONFIRMATION

IF CONFIRMED, THIS ORDER WILL AUTHORISE THE NATIONAL TRANSPORT AUTHORITY TO ACOUIRE COMPULSORILY THE FOLLOWING LAND AS DESCRIBED IN PART I AND PART II OF THE SCHEDULE (SEE CORRESPONDING MAP ADJACENT) FOR THE PURPOSES OF CONSTRUCTION OF THE BALLYMUN/FINGLAS TO CITY CENTRE CORE BUS CORRIDOR SCHEME FOR THE PURPOSES OF FACILITATING PUBLIC TRANSPORT, AND TOGETHER WITH ALL ANCILLARY AND CONSEQUENTIAL WORKS ASSOCIATED THEREWITH.

A copy of the National Transport Authority Ballymun/Finglas to City Centre Core Bus Corridor Scheme Compulsory Purchase Order 2022 and the deposited maps may be inspected at the following locations on working days during the opening hours listed below from Tuesday 20th September 2022 to Tuesday 15th November 2022.

> **National Transport Authority** Dún Scéine **Harcourt Lane** Dublin 2, D02 WT20

**Opening Hours** Monday to Friday 9:15 to 16:00

An Bord Pleanála 64 Marlborough Street **Dublin 1, D01 V902** 

**Opening Hours** Monday to Friday 9:15 to 17:30

A copy of this Order and the deposited maps are also available for inspection on the National Transport Authority website for the Ballymun/Finglas to City Centre Core Bus Corridor Scheme at: www.ballymunfinglasscheme.ie

Any parties with an interest in these lands may make an objection which must state in writing the grounds of the objection in relation to the Order to An Bord Pleanála (Strategic Infrastructure Division), 64 Marlborough Street, Dublin 1, D01 V902, so as to reach the said board before 5.30pm on 15<sup>th</sup> November 2022.

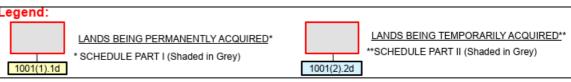
Additional information in relation to the Ballymun/Finglas to City Centre Core Bus Corridor Scheme including a copy of the Environmental Impact Assessment Report (EIAR) and the Natura Impact Statement (NIS) are also available at the above location for inspection and/or purchase (in the case of the EIAR/NIS) and for inspection and downloading on the above mentioned website. Submissions may be made in writing to An Bord Pleanála in relation to (i) the likely effects on the environment of the proposed road development, (ii) the implications of the proposed road development for proper planning and sustainable development in the area in which it is proposed to situate the proposed road development and (iii) the likely significant effects of the proposed road development on European Sites between TUESDAY 20<sup>TH</sup> SEPTEMBER 2022 TO TUESDAY 15<sup>TH</sup> NOVEMBER 2022.

**SIGNED:** National Transport Authority

AIDAN GALLAGHER, Head of Bus Connects Dublin Infrastructure,

DATE OF ERECTION OF SITE NOTICE: 20th of September 2022

Ballymun/Finglas to City Centre NTA Core Bus Corridor Scheme Compulsory Purchase Order 2022



### SCHEDULE PART I

## Lands Being Permanently Acquired

Number on	Ouantity	, Description, and situation of land	Owners or Reputed Owners	Lessees or Reputed Lessees	Occupiers
map		, – <b>t</b> , –			<b>-</b>
deposited at	•				
NTA					
1001(12).1i	Area (Ha):	0.02024	Dublin City Council,	None	Owner(s)
	Area (m2):	202.4	Civic Offices,		
1	Description:	Community	Wood Quay,		
	County:	Dublin	Dublin 8,		
	Address:	Mellowes Park, Finglas Road, Finglas,	D08 RF3F		
		Dublin 11			









NOTICE IS HEREBY GIVEN THAT THE NATIONAL TRANSPORT AUTHORITY HAS MADE:

# THE NATIONAL TRANSPORT AUTHORITY BALLYMUN/FINGLAS TO CITY CENTRE CORE BUS CORRIDOR SCHEME COMPULSORY PURCHASE ORDER 2022

WHICH IS BEING SUBMITTED TO AN BORD PLEANÁLA FOR CONFIRMATION

IF CONFIRMED, THIS ORDER WILL AUTHORISE THE NATIONAL TRANSPORT AUTHORITY TO ACQUIRE COMPULSORILY THE FOLLOWING LAND AS DESCRIBED IN PART I AND PART II OF THE SCHEDULE (SEE CORRESPONDING MAP ADJACENT) FOR THE PURPOSES OF CONSTRUCTION OF THE BALLYMUN/FINGLAS TO CITY CENTRE CORE BUS CORRIDOR SCHEME FOR THE PURPOSES OF FACILITATING PUBLIC TRANSPORT, AND TOGETHER WITH ALL ANCILLARY AND CONSEQUENTIAL WORKS ASSOCIATED THEREWITH.

A copy of the National Transport Authority Ballymun/Finglas to City Centre Core Bus Corridor Scheme Compulsory Purchase Order 2022 and the deposited maps may be inspected at the following locationson working days during the opening hours listed below from **Tuesday 20<sup>th</sup> September 2022 to Tuesday 15<sup>th</sup> November 2022**.

National Transport Authority Dún Scéine Harcourt Lane Dublin 2, D02 WT20

Opening Hours Monday to Friday 9:15 to 16:00 An Bord Pleanála 64 Marlborough Street Dublin 1, D01 V902

Opening Hours Monday to Friday 9:15 to 17:30

A copy of this Order and the deposited maps are also available for inspection on the National Transport Authority website for the Ballymun/Finglas to City Centre Core Bus Corridor Scheme at: <a href="https://www.ballymunfinglasscheme.ie">www.ballymunfinglasscheme.ie</a>

Any parties with an interest in these lands may make an objection which must state in writing the grounds of the objection in relation to the Order to An Bord Pleanála (Strategic Infrastructure Division), 64 Marlborough Street, Dublin 1, D01 V902, so as to reach the said board before 5.30pm on 15<sup>th</sup> November 2022.

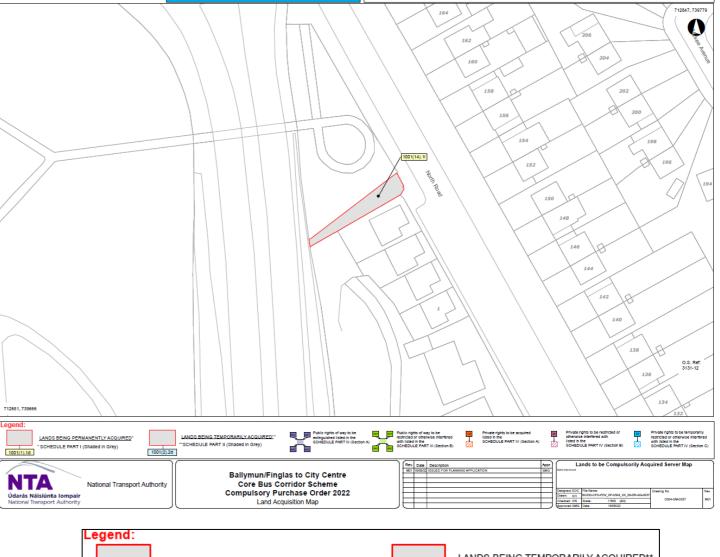
Additional information in relation to the Ballymun/Finglas to City Centre Core Bus Corridor Scheme including a copy of the Environmental Impact Assessment Report (EIAR) and the Natura Impact Statement (NIS) are also available at the above location for inspection and/or purchase (in the case of the EIAR/NIS) and for inspection and downloading on the above mentioned website. Submissions may be made in writing to An Bord Pleanála in relation to (i) the likely effects on the environment of the proposed road development, (ii) the implications of the proposed road development for proper planning and sustainable development in the area in which it is proposed to situate the proposed road development and (iii) the likely significant effects of the proposed road development on European Sites between TUESDAY 20<sup>TH</sup> SEPTEMBER 2022 TO TUESDAY 15<sup>TH</sup> NOVEMBER 2022.

SIGNED:

National Transport Authority

AIDAN GALLAGHER, Head of Bus Connects Dublin Infrastructure,

DATE OF ERECTION OF SITE NOTICE: 20th of September 2022





#### SCHEDULE PART I

### Lands Being Permanently Acquired

Land other than land consisting of a house or houses unfit for human habitation and not capable of being rendered fit for human habitation at reasonable expension. Owners or Reputed Owners | Lessees or Reputed Lessees Quantity, Description, and situation of land deposited at NTA 0.01116 1001(14).1i Area (Ha): Dublin City Council Owner(s) Civic Offices. Area (m2): 111.6 Wood Quay, County: Dublin 8. Plot between North Road and Finglas D08 RF3F Address: Road, Finglas, Dublin 11









NOTICE IS HEREBY GIVEN THAT THE NATIONAL TRANSPORT AUTHORITY HAS MADE:

# THE NATIONAL TRANSPORT AUTHORITY BALLYMUN/FINGLAS TO CITY CENTRE CORE BUS CORRIDOR SCHEME COMPULSORY PURCHASE ORDER 2022

WHICH IS BEING SUBMITTED TO AN BORD PLEANÁLA FOR CONFIRMATION

IF CONFIRMED, THIS ORDER WILL AUTHORISE THE NATIONAL TRANSPORT AUTHORITY TO ACQUIRE COMPULSORILY THE FOLLOWING LAND AS DESCRIBED IN PART I AND PART II OF THE SCHEDULE (SEE CORRESPONDING MAP ADJACENT) FOR THE PURPOSES OF CONSTRUCTION OF THE BALLYMUN/FINGLAS TO CITY CENTRE CORE BUS CORRIDOR SCHEME FOR THE PURPOSES OF FACILITATING PUBLIC TRANSPORT, AND TOGETHER WITH ALL ANCILLARY AND CONSEQUENTIAL WORKS ASSOCIATED THEREWITH.

A copy of the National Transport Authority Ballymun/Finglas to City Centre Core Bus Corridor Scheme Compulsory Purchase Order 2022 and the deposited maps may be inspected at the following locations on working days during the opening hours listed below from **Tuesday 20<sup>th</sup> September 2022 to Tuesday 15<sup>th</sup> November 2022**.

National Transport Authority Dún Scéine Harcourt Lane Dublin 2, D02 WT20

Opening Hours Monday to Friday 9:15 to 16:00 An Bord Pleanála 64 Marlborough Street Dublin 1, D01 V902

Opening Hours Monday to Friday 9:15 to 17:30

A copy of this Order and the deposited maps are also available for inspection on the National Transport Authority website for the Ballymun/Finglas to City Centre Core Bus Corridor Scheme at: <a href="https://www.ballymunfinglasscheme.ie">www.ballymunfinglasscheme.ie</a>

Any parties with an interest in these lands may make an objection which must state in writing the grounds of the objection in relation to the Order to An Bord Pleanála (Strategic Infrastructure Division), 64 Marlborough Street, Dublin 1, D01 V902, so as to reach the said board before 5.30pm on 15<sup>th</sup> November 2022.

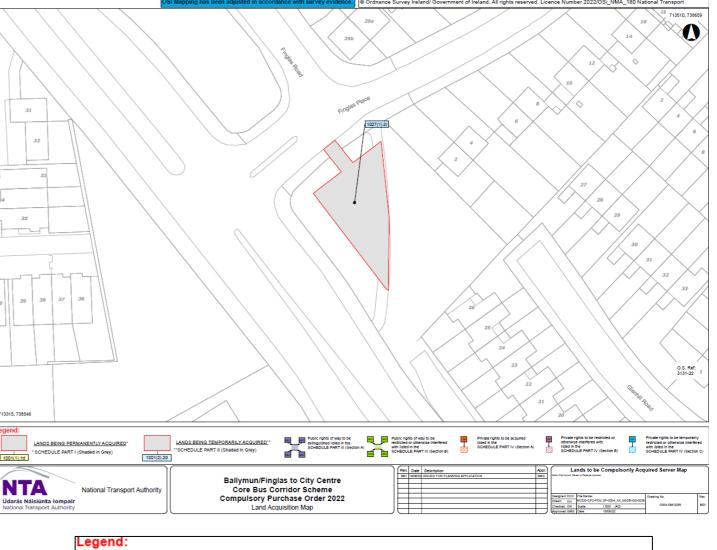
Additional information in relation to the Ballymun/Finglas to City Centre Core Bus Corridor Scheme including a copy of the Environmental Impact Assessment Report (EIAR) and the Natura Impact Statement (NIS) are also available at the above location for inspection and/or purchase (in the case of the EIAR/NIS) and for inspection and downloading on the above mentioned website. Submissions may be made in writing to An Bord Pleanála in relation to (i) the likely effects on the environment of the proposed road development, (ii) the implications of the proposed road development for proper planning and sustainable development in the area in which it is proposed to situate the proposed road development and (iii) the likely significant effects of the proposed road development on European Sites between TUESDAY 20<sup>TH</sup> SEPTEMBER 2022 TO TUESDAY 15<sup>TH</sup> NOVEMBER 2022.

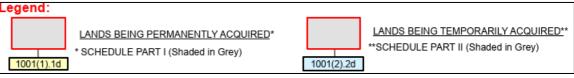
SIGNED:

National Transport Authority

AIDAN GALLAGHER, Head of Bus Connects Dublin Infrastructure,

DATE OF ERECTION OF SITE NOTICE: 20th of September 2022





## SCHEDULE PART II

### Lands Being Temporarily Acquired

Land other than land consisting of a house or houses unfit for human habitation and not capable of being rendered fit for human habitation at reasonable expense

Number on	Quantity	, Description, and situation of land	Owners or Reputed Owners	Lessees or Reputed Lessees	Occupiers
map					
deposited at					
NTA					
1027(1).2i	Area (Ha):	0.04522	Dublin City Council,	None	Owner(s)
	Area (m2):	452.2	Civic Offices,		
	Description:	Community	Wood Quay,		
	County:	Dublin	Dublin 8,		
	Address:	Green space at junction of Finglas	D08 RF3F		
		Road and Finglas Place, Finglas,			
		Dublin 11			









NOTICE IS HEREBY GIVEN THAT THE NATIONAL TRANSPORT AUTHORITY HAS MADE:

## THE NATIONAL TRANSPORT AUTHORITY BALLYMUN/FINGLAS TO CITY CENTRE CORE **BUS CORRIDOR SCHEME COMPULSORY PURCHASE ORDER 2022**

WHICH IS BEING SUBMITTED TO AN BORD PLEANÁLA FOR CONFIRMATION

IF CONFIRMED, THIS ORDER WILL AUTHORISE THE NATIONAL TRANSPORT AUTHORITY TO ACOUIRE COMPULSORILY THE FOLLOWING LAND AS DESCRIBED IN PART I AND PART II OF THE SCHEDULE (SEE CORRESPONDING MAP ADJACENT) FOR THE PURPOSES OF CONSTRUCTION OF THE BALLYMUN/FINGLAS TO CITY CENTRE CORE BUS CORRIDOR SCHEME FOR THE PURPOSES OF FACILITATING PUBLIC TRANSPORT, AND TOGETHER WITH ALL ANCILLARY AND CONSEQUENTIAL WORKS ASSOCIATED THEREWITH.

A copy of the National Transport Authority Ballymun/Finglas to City Centre Core Bus Corridor Scheme Compulsory Purchase Order 2022 and the deposited maps may be inspected at the following locations on working days during the opening hours listed below from Tuesday 20th September 2022 to Tuesday 15th November 2022.

> **National Transport Authority** Dún Scéine **Harcourt Lane** Dublin 2, D02 WT20

**Opening Hours** Monday to Friday 9:15 to 16:00

An Bord Pleanála 64 Marlborough Street **Dublin 1, D01 V902** 

**Opening Hours** Monday to Friday 9:15 to 17:30

A copy of this Order and the deposited maps are also available for inspection on the National Transport Authority website for the Ballymun/Finglas to City Centre Core Bus Corridor Scheme at: www.ballymunfinglasscheme.ie

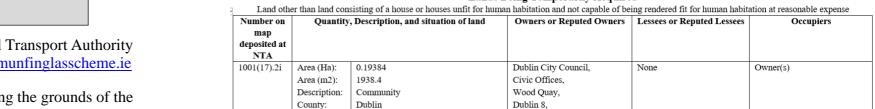
Any parties with an interest in these lands may make an objection which must state in writing the grounds of the objection in relation to the Order to An Bord Pleanála (Strategic Infrastructure Division), 64 Marlborough Street, Dublin 1, D01 V902, so as to reach the said board before 5.30pm on 15<sup>th</sup> November 2022.

Additional information in relation to the Ballymun/Finglas to City Centre Core Bus Corridor Scheme including a copy of the Environmental Impact Assessment Report (EIAR) and the Natura Impact Statement (NIS) are also available at the above location for inspection and/or purchase (in the case of the EIAR/NIS) and for inspection and downloading on the above mentioned website. Submissions may be made in writing to An Bord Pleanála in relation to (i) the likely effects on the environment of the proposed road development, (ii) the implications of the proposed road development for proper planning and sustainable development in the area in which it is proposed to situate the proposed road development and (iii) the likely significant effects of the proposed road development on European Sites between TUESDAY 20<sup>TH</sup> SEPTEMBER 2022 TO TUESDAY 15<sup>TH</sup> NOVEMBER 2022.

**SIGNED:** National Transport Authority

AIDAN GALLAGHER, Head of Bus Connects Dublin Infrastructure,

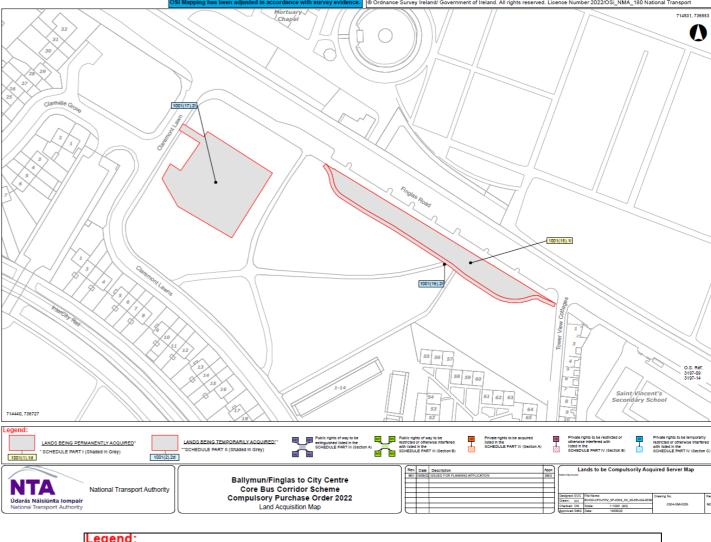
DATE OF ERECTION OF SITE NOTICE: 20th of September 2022




Green space at Claremont Lawns

Finglas Road, Dublin 11

Address:





D08 RF3F

#### SCHEDULE PART II **Lands Being Temporarily Acquired**









NOTICE IS HEREBY GIVEN THAT THE NATIONAL TRANSPORT AUTHORITY HAS MADE:

## THE NATIONAL TRANSPORT AUTHORITY BALLYMUN/FINGLAS TO CITY CENTRE CORE **BUS CORRIDOR SCHEME COMPULSORY PURCHASE ORDER 2022**

WHICH IS BEING SUBMITTED TO AN BORD PLEANÁLA FOR CONFIRMATION

IF CONFIRMED, THIS ORDER WILL AUTHORISE THE NATIONAL TRANSPORT AUTHORITY TO ACOUIRE COMPULSORILY THE FOLLOWING LAND AS DESCRIBED IN PART I AND PART II OF THE SCHEDULE (SEE CORRESPONDING MAP ADJACENT) FOR THE PURPOSES OF CONSTRUCTION OF THE BALLYMUN/FINGLAS TO CITY CENTRE CORE BUS CORRIDOR SCHEME FOR THE PURPOSES OF FACILITATING PUBLIC TRANSPORT, AND TOGETHER WITH ALL ANCILLARY AND CONSEQUENTIAL WORKS ASSOCIATED THEREWITH.

A copy of the National Transport Authority Ballymun/Finglas to City Centre Core Bus Corridor Scheme Compulsory Purchase Order 2022 and the deposited maps may be inspected at the following locations on working days during the opening hours listed below from Tuesday 20th September 2022 to Tuesday 15th November 2022.

> **National Transport Authority** Dún Scéine **Harcourt Lane** Dublin 2, D02 WT20

**Opening Hours** Monday to Friday 9:15 to 16:00

DATE OF ERECTION OF SITE NOTICE: 20th of September 2022

An Bord Pleanála 64 Marlborough Street **Dublin 1, D01 V902** 

**Opening Hours** Monday to Friday 9:15 to 17:30

A copy of this Order and the deposited maps are also available for inspection on the National Transport Authority website for the Ballymun/Finglas to City Centre Core Bus Corridor Scheme at: www.ballymunfinglasscheme.ie

Any parties with an interest in these lands may make an objection which must state in writing the grounds of the objection in relation to the Order to An Bord Pleanála (Strategic Infrastructure Division), 64 Marlborough Street, Dublin 1, D01 V902, so as to reach the said board before 5.30pm on 15<sup>th</sup> November 2022.

Additional information in relation to the Ballymun/Finglas to City Centre Core Bus Corridor Scheme including a copy of the Environmental Impact Assessment Report (EIAR) and the Natura Impact Statement (NIS) are also available at the above location for inspection and/or purchase (in the case of the EIAR/NIS) and for inspection and downloading on the above mentioned website. Submissions may be made in writing to An Bord Pleanála in relation to (i) the likely effects on the environment of the proposed road development, (ii) the implications of the proposed road development for proper planning and sustainable development in the area in which it is proposed to situate the proposed road development and (iii) the likely significant effects of the proposed road development on European Sites between TUESDAY 20<sup>TH</sup> SEPTEMBER 2022 TO TUESDAY 15<sup>TH</sup> NOVEMBER 2022.

**SIGNED:** National Transport Authority

AIDAN GALLAGHER, Head of Bus Connects Dublin Infrastructure,

Ballymun/Finglas to City Centre Core Bus Corridor Scheme Compulsory Purchase Order 2022 egend: LANDS BEING TEMPORARILY ACQUIRED\*\* LANDS BEING PERMANENTLY ACQUIRED \*SCHEDULE PART II (Shaded in Grey) SCHEDULE PART I (Shaded in Grey) 1001(1).1d 1001(2).2d SCHEDULE

## PART I

### ▲ Lands Being Permanently Acquired

4	Land other	er than land con	sisting of a house or houses unfit for huma	ouses unfit for human habitation and not capable of being rendered fit for human habitation at reasonable expense			
	Number on Quantity, Description, and situation of land		Owners or Reputed Owners	Lessees or Reputed Lessees	Occupiers		
	map						
-   -	deposited at	lat					
	NTA						
[]	1001(15).1i	Area (Ha):	0.13207	Dublin City Council,	None	Owner(s)	
		Area (m2):	1320.7	Civic Offices,			
		Description:	Community	Wood Quay,			
		County:	Dublin	Dublin 8,			
		Address:	Green space at Claremont Lawns,	D08 RF3F			
			Finglas Road, Dublin 11				

#### SCHEDULE PART II

#### Lands Being Temporarily Acquired

Number on	Quantity	, Description, and situation of land	Owners or Reputed Owners	Lessees or Reputed Lessees	Occupiers
map					
deposited at					
NTA					
1001(16).2i	Area (Ha):	0.03092	Dublin City Council,	None	Owner(s)
	Area (m2):	309.2	Civic Offices,		
	Description:	Community	Wood Quay,		
	County:	Dublin	Dublin 8,		
	Address:	Green space at Claremont Lawns,	D08 RF3F		
		Finglas Road, Dublin 11			









# NOTICE OF RESTRICTION OF OR INTERFERENCE WITH EXISTING PUBLIC RIGHT OF WAY

# SITE NOTICE

NOTICE IS HEREBY GIVEN THAT THE NATIONAL TRANSPORT AUTHORITY HAS MADE:

THE NATIONAL TRANSPORT AUTHORITY BALLYMUN/FINGLAS TO CITY CENTRE CORE
BUS CORRIDOR SCHEME
COMPULSORY PURCHASE ORDER 2022

WHICH IS BEING SUBMITTED TO AN BORD PLEANÁLA FOR CONFIRMATION

IF CONFIRMED, THIS ORDER WILL AUTHORISE THE NATIONAL TRANSPORT AUTHORITY TO RESTRICT OR OTHERWISE INTERFERE WITH THE FOLLOWING PUBLIC RIGHT OF WAY AS DESCRIBED IN PART III (SECTION B) OF THE SCHEDULE (EXTRACT BELOW).

# SCHEDULE (EXTRACT) PART III (Section B)

map at the nominated office	Description of public rights of way to be restricted or otherwise interfered with
locations or NTA website	
BA	Rights of vehicular traffic in a northbound direction over that section of the public right of way on Ballymun Road, Glasnevin, (over a length of 80m between the junction with Claremont Avenue at the northern end and Church Avenue at the southern end) in the County of Dublin and between the lines BA1 and BA2, shown coloured green on the deposit map reference 0304-DM-0004.

A copy of the National Transport Authority Ballymun/Finglas to City Centre Core Bus Corridor Scheme Compulsory Purchase Order 2022 and the deposited maps may be inspected at the following locations on working days during the opening hours listed below from **Tuesday 20<sup>th</sup> September 2022 to Tuesday 15<sup>th</sup> November 2022**.

National Transport Authority Dún Scéine Harcourt Lane Dublin 2, D02 WT20

Opening Hours Monday to Friday 9:15 to 16:00 An Bord Pleanála 64 Marlborough Street Dublin 1, D01 V902

Opening Hours Monday to Friday 9:15 to 17:30

A copy of this Order and the deposited maps are also available for inspection on the National Transport Authority website for the Ballymun/Finglas to City Centre Core Bus Corridor Scheme at: www.ballymunfinglasscheme.ie.

Any objection to the restriction of or interference with the said public right of way should be made in writing to An Bord Pleanála (Strategic Infrastructure Division), 64 Marlborough Street, Dublin 1, D01 V902, so as to reach the said board before 5.30pm Tuesday 15<sup>th</sup> November 2022.

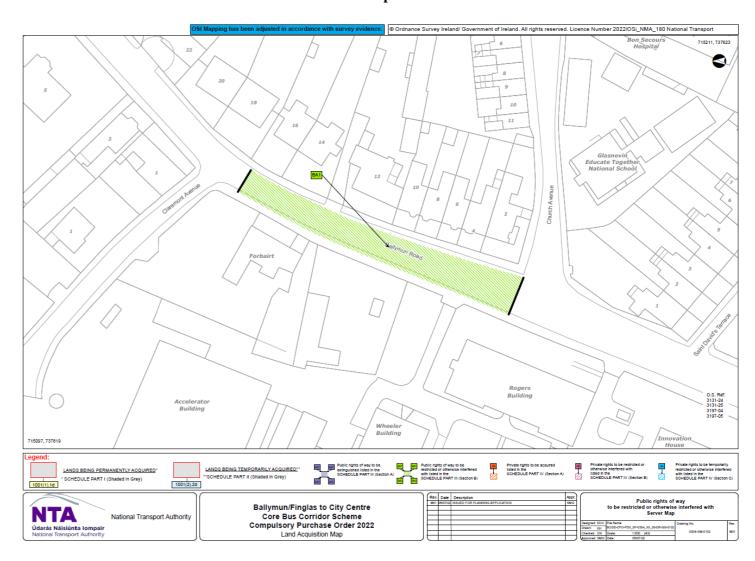
Additional information in relation to the Ballymun/Finglas to City Centre Core Bus Corridor Scheme including a copy of the Environmental Impact Assessment Report (EIAR), and the Natura Impact Statement (NIS) are also available at the above location for inspection and/or purchase (in the case of the EIAR/NIS) and for inspection and downloading on the above mentioned website. Submissions may be made in writing to An Bord Pleanála in relation to (i) the likely effects on the environment of the proposed road development, (ii) the implications of the proposed road development for proper planning and sustainable development and (iii) the likely significant effects of the proposed development on European Sites between TUESDAY 20<sup>TH</sup> SEPTEMBER 2022 TO TUESDAY 15<sup>TH</sup> NOVEMBER 2022.

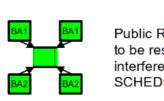
SIGNED:

National Transport Authority

AIDAN GALLAGHER, Head of Bus Connects Dublin Infrastructure,

DATE OF ERECTION OF SITE NOTICE: 20th of September 2022





Public Rights of Way proposed to be restricted or otherwise interfered with listed in the SCHEDULE PART III (Section B)









# NOTICE OF RESTRICTION OF OR INTERFERENCE WITH EXISTING PUBLIC RIGHT OF WAY

# SITE NOTICE

NOTICE IS HEREBY GIVEN THAT THE NATIONAL TRANSPORT AUTHORITY HAS MADE:

THE NATIONAL TRANSPORT AUTHORITY BALLYMUN/FINGLAS TO CITY CENTRE CORE
BUS CORRIDOR SCHEME
COMPULSORY PURCHASE ORDER 2022

WHICH IS BEING SUBMITTED TO AN BORD PLEANÁLA FOR CONFIRMATION

IF CONFIRMED, THIS ORDER WILL AUTHORISE THE NATIONAL TRANSPORT AUTHORITY TO RESTRICT OR OTHERWISE INTERFERE WITH THE FOLLOWING PUBLIC RIGHT OF WAY AS DESCRIBED IN PART III (SECTION B) OF THE SCHEDULE (EXTRACT BELOW).

# SCHEDULE (EXTRACT) PART III (Section B)

Reference on the deposited	Description of public rights of way to be restricted or otherwise
map at the nominated office	interfered with
locations or NTA website	
BB	Rights of vehicular traffic in an eastbound direction over that section of
	the public right of way on St. Mobhi Drive, Glasnevin, (at the junction
	with St. Mobhi Road) in the County of Dublin and between the lines
	BB1 and BB2, shown coloured green on the deposit map reference
	0304-DM-0006.

A copy of the National Transport Authority Ballymun/Finglas to City Centre Core Bus Corridor Scheme Compulsory Purchase Order 2022 and the deposited maps may be inspected at the following locations on working days during the opening hours listed below from **Tuesday 20<sup>th</sup> September 2022 to Tuesday 15<sup>th</sup> November 2022**.

National Transport Authority
Dún Scéine
Harcourt Lane
Dublin 2, D02 WT20

Opening Hours Monday to Friday 9:15 to 16:00 An Bord Pleanála 64 Marlborough Street Dublin 1, D01 V902

Opening Hours Monday to Friday 9:15 to 17:30

A copy of this Order and the deposited maps are also available for inspection on the National Transport Authority website for the Ballymun/Finglas to City Centre Core Bus Corridor Scheme at: www.ballymunfinglasscheme.ie.

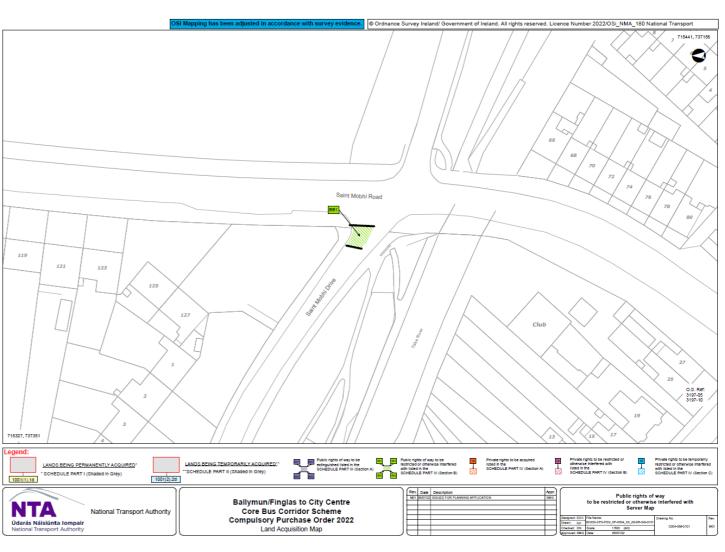
Any objection to the restriction of or interference with the said public right of way should be made in writing to An Bord Pleanála (Strategic Infrastructure Division), 64 Marlborough Street, Dublin 1, D01 V902, so as to reach the said board before 5.30pm on Tuesday 15<sup>th</sup> November 2022.

Additional information in relation to the Ballymun/Finglas to City Centre Core Bus Corridor Scheme including a copy of the Environmental Impact Assessment Report (EIAR), and the Natura Impact Statement (NIS) are also available at the above location for inspection and/or purchase (in the case of the EIAR/NIS) and for inspection and downloading on the above mentioned website. Submissions may be made in writing to An Bord Pleanála in relation to (i) the likely effects on the environment of the proposed road development, (ii) the implications of the proposed road development for proper planning and sustainable development and (iii) the likely significant effects of the proposed development on European Sites between TUESDAY 20<sup>TH</sup> SEPTEMBER 2022 TO TUESDAY 15<sup>TH</sup> NOVEMBER 2022.

SIGNED: National Transport Authority

AIDAN GALLAGHER, Head of Bus Connects Dublin Infrastructure,

### DATE OF ERECTION OF SITE NOTICE: 20<sup>TH</sup> OF SEPTEMBER 2022













NOTICE IS HEREBY GIVEN THAT THE NATIONAL TRANSPORT AUTHORITY HAS MADE:

# THE NATIONAL TRANSPORT AUTHORITY BALLYMUN/FINGLAS TO CITY CENTRE CORE BUS CORRIDOR SCHEME COMPULSORY PURCHASE ORDER 2022

WHICH IS BEING SUBMITTED TO AN BORD PLEANÁLA FOR CONFIRMATION

IF CONFIRMED, THIS ORDER WILL AUTHORISE THE NATIONAL TRANSPORT AUTHORITY TO ACQUIRE COMPULSORILY THE FOLLOWING LAND AS DESCRIBED IN PART I AND PART II OF THE SCHEDULE (SEE CORRESPONDING MAP ADJACENT) FOR THE PURPOSES OF CONSTRUCTION OF THE BALLYMUN/FINGLAS TO CITY CENTRE CORE BUS CORRIDOR SCHEME FOR THE PURPOSES OF FACILITATING PUBLIC TRANSPORT, AND TOGETHER WITH ALL ANCILLARY AND CONSEQUENTIAL WORKS ASSOCIATED THEREWITH.

A copy of the National Transport Authority Ballymun/Finglas to City Centre Core Bus Corridor Scheme Compulsory Purchase Order 2022 and the deposited maps may be inspected at the following locations on working days during the opening hours listed below from **Tuesday 20<sup>th</sup> September 2022 to Tuesday 15<sup>th</sup> November 2022**.

National Transport Authority Dún Scéine Harcourt Lane Dublin 2, D02 WT20

Opening Hours Monday to Friday 9:15 to 16:00 An Bord Pleanála 64 Marlborough Street Dublin 1, D01 V902

Opening Hours Monday to Friday 9:15 to 17:30

A copy of this Order and the deposited maps are also available for inspection on the National Transport Authority website for the Ballymun/Finglas to City Centre Core Bus Corridor Scheme at: <a href="https://www.ballymunfinglasscheme.ie">www.ballymunfinglasscheme.ie</a>

Any parties with an interest in these lands may make an objection which must state in writing the grounds of the objection in relation to the Order to An Bord Pleanála (Strategic Infrastructure Division), 64 Marlborough Street, Dublin 1, D01 V902, so as to reach the said board before 5.30pm on 15<sup>th</sup> November 2022.

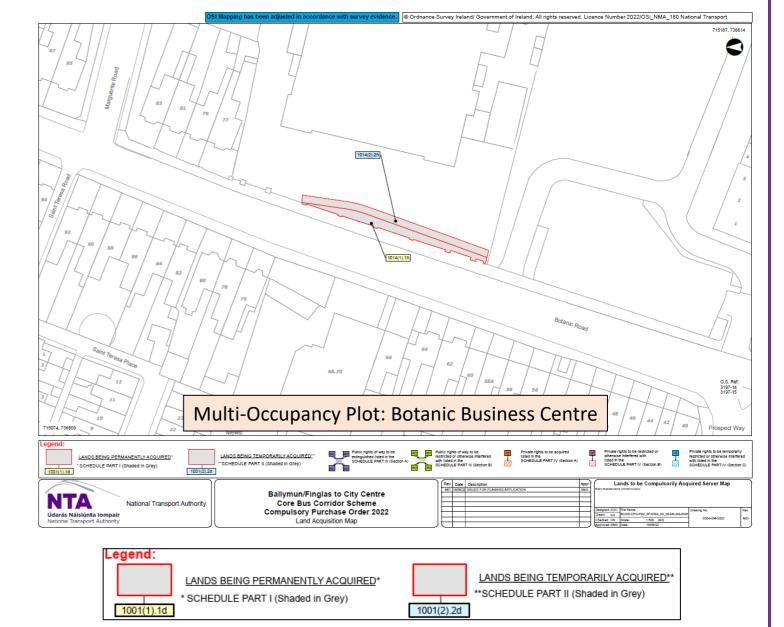
Additional information in relation to the Ballymun/Finglas to City Centre Core Bus Corridor Scheme including a copy of the Environmental Impact Assessment Report (EIAR) and the Natura Impact Statement (NIS) are also available at the above location for inspection and/or purchase (in the case of the EIAR/NIS) and for inspection and downloading on the above mentioned website. Submissions may be made in writing to An Bord Pleanála in relation to (i) the likely effects on the environment of the proposed road development, (ii) the implications of the proposed road development for proper planning and sustainable development in the area in which it is proposed to situate the proposed road development and (iii) the likely significant effects of the proposed road development on European Sites between TUESDAY 20<sup>TH</sup> SEPTEMBER 2022 TO TUESDAY 15<sup>TH</sup> NOVEMBER 2022.

SIGNED:

National Transport Authority

AIDAN GALLAGHER, Head of Bus Connects Dublin Infrastructure,

DATE OF ERECTION OF SITE NOTICE: 20th of September 2022



#### SCHEDULE PART I

Lands Being Permanently Acquired

Land oth	er than land con	sisting of a house or houses unfit for huma	man habitation and not capable of being rendered fit for human habitation at reasonable expense			
Number on	Quantity	, Description, and situation of land	Owners or Reputed Owners	Lessees or Reputed Lessees	Occupiers	
map						
deposited at						
NTA						
1014(1).1h	Area (Ha):	0.01000	Botanic Business Centre	NCBI Group CLG,	Lessee(s)	
	Area (m2):	100.0	Unlimited Company,	Whitworth Road,		
	Description:	Zoned	7 Fields Terrace,	Drumcondra,		
	County:	Dublin	Ranelagh,	Dublin 9		
	Address:	Botanic Business Centre, Botanic	Dublin 6			
		Road, Glasnevin, Dublin 9				

#### ▲ SCHEDULE PART II

▲ Lands Being Temporarily Acquired

Land other than land consisting of a house or houses unfit for human habitation and not capable of being rendered fit for human habitation at reasonable expense

Number on			Owners or Reputed Owners	Lessees or Reputed Lessees	Occupiers
map					
deposited at NTA					
1014(2).2h	Area (Ha):	0.01065	Botanic Business Centre	NCBI Group CLG,	Lessee(s)
	Area (m2):	106.5	Unlimited Company,	Whitworth Road,	
	Description:	Zoned	7 Fields Terrace,	Drumcondra,	
	County:	Dublin	Ranelagh,	Dublin 9	
	Address:	Botanic Business Centre, Botanic	Dublin 6		
		Road, Glasnevin, Dublin 9			







Project Ireland 2040

## NATIONAL TRANSPORT AUTHORITY **BALLYMUN/FINGLAS TO CITY CENTRE CORE BUS CORRIDOR SCHEME COMPULSORY PURCHASE ORDER 2022** SITE NOTICE

NOTICE IS HEREBY GIVEN THAT THE NATIONAL TRANSPORT AUTHORITY HAS MADE:

## THE NATIONAL TRANSPORT AUTHORITY BALLYMUN/FINGLAS TO CITY CENTRE CORE **BUS CORRIDOR SCHEME COMPULSORY PURCHASE ORDER 2022**

WHICH IS BEING SUBMITTED TO AN BORD PLEANÁLA FOR CONFIRMATION

IF CONFIRMED, THIS ORDER WILL AUTHORISE THE NATIONAL TRANSPORT AUTHORITY TO ACOUIRE COMPULSORILY THE FOLLOWING LAND AS DESCRIBED IN PART I AND PART II OF THE SCHEDULE (SEE CORRESPONDING MAP ADJACENT) FOR THE PURPOSES OF CONSTRUCTION OF THE BALLYMUN/FINGLAS TO CITY CENTRE CORE BUS CORRIDOR SCHEME FOR THE PURPOSES OF FACILITATING PUBLIC TRANSPORT, AND TOGETHER WITH ALL ANCILLARY AND CONSEQUENTIAL WORKS ASSOCIATED THEREWITH.

A copy of the National Transport Authority Ballymun/Finglas to City Centre Core Bus Corridor Scheme Compulsory Purchase Order 2022 and the deposited maps may be inspected at the following locations on working days during the opening hours listed below from Tuesday 20th September 2022 to Tuesday 15th November 2022.

> **National Transport Authority** Dún Scéine **Harcourt Lane** Dublin 2, D02 WT20

**Opening Hours** Monday to Friday 9:15 to 16:00

An Bord Pleanála 64 Marlborough Street **Dublin 1, D01 V902** 

**Opening Hours** Monday to Friday 9:15 to 17:30

A copy of this Order and the deposited maps are also available for inspection on the National Transport Authority website for the Ballymun/Finglas to City Centre Core Bus Corridor Scheme at: www.ballymunfinglasscheme.ie

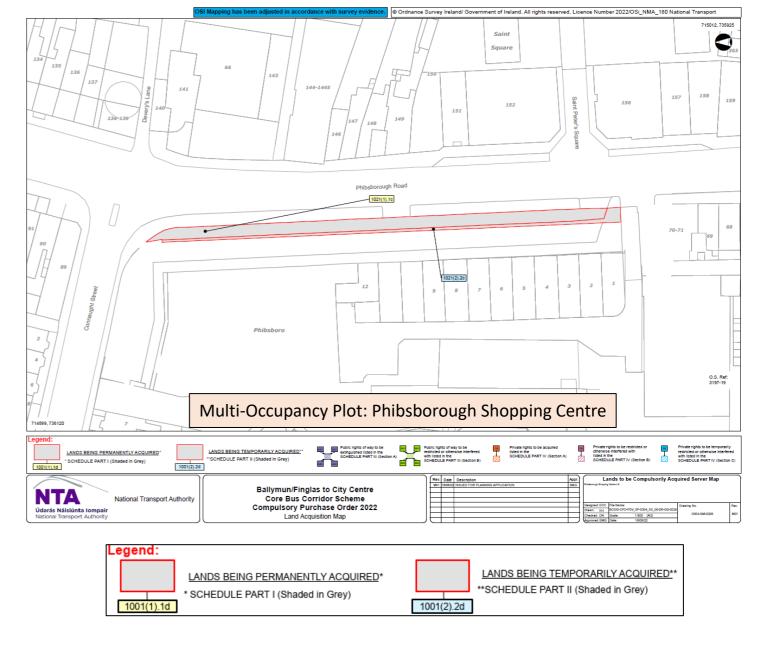
Any parties with an interest in these lands may make an objection which must state in writing the grounds of the objection in relation to the Order to An Bord Pleanála (Strategic Infrastructure Division), 64 Marlborough Street, Dublin 1, D01 V902, so as to reach the said board before 5.30pm on 15<sup>th</sup> November 2022.

Additional information in relation to the Ballymun/Finglas to City Centre Core Bus Corridor Scheme including a copy of the Environmental Impact Assessment Report (EIAR) and the Natura Impact Statement (NIS) are also available at the above location for inspection and/or purchase (in the case of the EIAR/NIS) and for inspection and downloading on the above mentioned website. Submissions may be made in writing to An Bord Pleanála in relation to (i) the likely effects on the environment of the proposed road development, (ii) the implications of the proposed road development for proper planning and sustainable development in the area in which it is proposed to situate the proposed road development and (iii) the likely significant effects of the proposed road development on European Sites between TUESDAY 20<sup>TH</sup> SEPTEMBER 2022 TO TUESDAY 15<sup>TH</sup> NOVEMBER 2022.

**SIGNED:** National Transport Authority

AIDAN GALLAGHER, Head of Bus Connects Dublin Infrastructure,

DATE OF ERECTION OF SITE NOTICE: 20th of September 2022



#### SCHEDULE PART I

Lands Being Permanently Acquired

Number on	Quantity, Description, and situation of land		Owners or Reputed Owners	Lessees or Reputed Lessees	Occupiers
map deposited at NTA					
1021(1).1c	Area (Ha): Area (m2): Description: County: Address:	0.03990 399.0 Commercial Dublin Phibsborough Shopping Centre, Phibsborough Road, Dublin 7	Phibsborough Shopping Centre Ltd, 6 Suffolk Street, Dublin 2, D02NY39	None	Abderrahmane Cherif, c/o Unit 16, Phibsborough Shopping Centre, Phibsborough Road, Dublin 7, D07V090

#### SCHEDULE PART II Lands Being Temporarily Acquired

Ì	Number on	per on Quantity, Description, and situation of land		Owners or Reputed Owners	Lessees or Reputed Lessees	Occupiers
	map deposited at NTA					
	1021(2).2c	Area (Ha): Area (m2): Description: County: Address:	0.01053 105.3 Commercial Dublin Phibsborough Shopping Centre, Phibsborough Road, Dublin 7	Phibsborough Shopping Centre Ltd, 6 Suffolk Street, Dublin 2, D02NY39	None	Abderrahmane Cherif, c/o Unit 16, Phibsborough Shopping Centre, Phibsborough Road, Dublin 7, D07V090